NOTICE!!

These documents have been scanned!

Do not place un-scanned documents beneath this notice!

Do not remove this notice from this file!

GPO Jacket No. 560-102 Print Order 61540 Rise Business Services, LLC Job=AZ15 6/24/2019



Box Number= AZ15127



Claim Begin-End: AMC427887-AMC427887

1 Initial Receipt



Form 3830-2 (January 2017)

UNITED STATES DEPARTMENT OF THE INTERIOR BUREAU OF LAND MANAGEMENT

MAINTENANCE FEE WAIVER CERTIFICATION

427887

FORM APPROVED OMB NO. 1004-0114 Expires: January 31, 2020

SEE INSTRUCTIONS ON PAGE 2

This small miner waiver is filed for the assessment year beginning on September 1, 2019 and ending on September 1,

The undersigned and all related parties owned ten or fewer mining claims, mill, or tunnel sites located and maintained on Federal lands in the United States of America on September 1, 2019.

The undersigned have performed the assessment work required by law for each mining claim listed prior to filing this waiver and understand that by filing this form, the undersigned must file an affidavit of assessment work with the Bureau of Land Management (BLM) by the December 30th following the filing of this waiver.

The undersigned understand that if the assessment work obligation has not yet come due under 30 U.S.C. 28 (for those claims in their first assessment year only), a notice of intent to hold reciting this condition must be recorded by the December 30th following the filing of this waiver.

The undersigned understand that mill and tunnel sites may also be listed on this waiver and be waived from payment of the maintenance fee, and that a notice of intent to hold for these sites is required to be filed with the BLM by the December 30th following the filing of this waiver.

The undersigned understand and acknowledge that pursuant to 43 U.S.C. 1212 and 18 U.S.C. 1001, the filing or recording of a false, fictitious, or fraudulent document with the BLM may result in a fine of up to \$250,000, a prison term not to exceed five years, or both.

| Continued on pa | (Owner's Mailing Address) | | (City) Mes with Wirt | (State) | (Zip Code) 8/28/19 pe |
|------------------|--|----------------------|-----------------------|---------------|--------------------------|
| | (Owner's Name - Please Print) | | (Owner's | Signature) | |
| | (Owner's Mailing Address) | | (City) | (State) | (Zip Code) |
| | (Owner's Name - Please Print) | | | Signature) | |
| | | ENTERED SEP 1 3 201 | 9 | | |
| | (Owner's Mailing Address) | , 16 | 2 | (State) | (Zip Code) |
| 3151 S | DARING QUIS DA | LAddress you LAS UCL | PAS | NO | 59128 |
| Jom (K | (Owner's Name - Please Print) | 9/13/19 10/18 | (Owner's | Signature) | |
| 7.00 | 21. | (() 20 | - 1 | 1) | |
| 1001 6 | (Owner's Mailing Address) | Defect (A | (City) | (State) | (Zip Code) |
| 9321 E | (Owner's Name - Please Print) CACTUS WAY | BIANTA | (Owner's | Signature) | 0-21-1 |
| Laura | GEORGE PEZZA | 1 homes | (San | | |
| he owner(s) (cla | aimants) of the above mining claims and sites ar | re: | A | | Tig de |
| 0. | | | | | |
|). | | | | > - | C) |
| | | | | 70 w | 70 |
| | | | | ARIZON | TIME |
| | | | | × = | S ECE |
| | | * | | OENIX. | Ra |
| | | | | PH C | 7 |
| | | | | | ₩ |
| · LMD | PROSPECTORS | / | AMC 4 | 27887 | |
| | CLAIM OR SITE NAM | IE . | BLM RECOR | RDATION SERIA | L NUMBER |

| (Owner's Name - Please Print) | (Owner's Signature) | | |
|-------------------------------|---------------------|------------------|-----------|
| (Owner's Mailing Address) | (City) | (State) | (Zip Code |
| (Owner's Name - Please Print) | (Own | ner's Signature) | |
| (Owner's Mailing Address) | (City) | (State) | (Zip Code |
| (Owner's Name - Please Print) | (Own | ner's Signature) | |
| (Owner's Mailing Address) | (City) | (State) | (Zip Code |
| (Owner's Name - Please Print) | (Own | ner's Signature) | |
| (Owner's Mailing Address) | (City) | (State) | (Zip Code |

INSTRUCTIONS

- 1. This certification is made under the provisions of 43 U.S.C. § 1744 and 30 U.S.C. §28-28k and the regulations thereunder (43 CFR Part 3830).
- 2. The claimant(s) must fill in the dates in paragraph 1 for the beginning and ending of the assessment year for which this waiver is sought.
- 3. The claimant(s) must fill in the date in paragraph 2 for the beginning of the assessment year for which this waiver is sought.
- 4. All claim and site names and BLM serial numbers must be listed for the mining claims, mill sites, and tunnel sites for which the waiver is sought.
- 5. All owners of the mining claims, mill sites, and tunnel sites and their addresses must be given.

false, fictitious or fraudulent statements or representations as to any matter within its jurisdiction.

- 6. This waiver form must be signed by all the claimants or their designated agent, in original form. If an agent is designated, a notarized designation of agent, signed by all of the claimants with proper address given, must be submitted with this waiver.
- 7. This form must be filed no later than September 1st for the upcoming assessment year in the BLM State Office where the mining claims or sites are recorded, or the waiver cannot be granted by the BLM. (Example: To obtain a waiver for the assessment year 2012, which begins on September 1, 2011, you must qualify for and file for a waiver no later than September 1, 2011, in the proper BLM State Office.)
- 8. For all mining claims which require assessment work, you must record an affidavit of labor on or before the December 30th immediately following the filing of this waiver. For all other mining claims or sites waived, you must record a notice of intent to hold on or before the December 30th immediately following the filing of this waiver.
- Mill and tunnel sites may also be listed on this waiver and be waived from payment of the maintenance fee. A notice of intent to hold for these sites is required to be filed by the December 30th following the filing of this waiver.

FOR OFFICIAL USE ONLY

Form 3830-2 (October 2013)

UNITED STATES DEPARTMENT OF THE INTERIOR BUREAU OF LAND MANAGEMENT

(426)

FORM APPROVED OMB NO. 1004-0114 Expires: October 31, 2016

MAINTENANCE FEE WAIVER CERTIFICATION

SEE INSTRUCTIONS ON PAGE 2

1. This small miner waiver is filed for the assessment year beginning on September 1, 2019 and ending on September 1, 2020

2 The undersigned and all related parties owned ten or fewer mining claims, mill, or tunnel sites located and maintained on Federal lands in the United States of America on September 1.2019

3. The undersigned have performed the assessment work required by law for each mining claim listed prior to filing this waiver and understand that by filing this form, the undersigned must file an affidavit of assessment work with the Bureau of Land Management (BLM) by the December 30th following the filing of this waiver.

4. The undersigned understand that if the assessment work obligation has not yet come due under 30 U.S.C. 28 (for those claims in their first assessment year only), a notice of intent to hold reciting this condition must be recorded by the December 30th following the filing of this waiver.

5. The undersigned understand that mill and tunnel sites may also be listed on this waiver and be waived from payment of the maintenance fee, and that a notice of intent to hold for these sites is required to be filed with the BLM by the December 30th following the filing of this waiver.

6. The undersigned understand and acknowledge that pursuant to 43 U.S.C. 1212 and 18 U.S.C. 1001, the filing or recording of a false, fictitious, or fraudulent document with the BLM may result in a fine of up to \$250,000, a prison term not to exceed five years, or both.

7 The mining claims, mill or tunnel sites for which this waiver from payment of the maintenance fees is requested are

| BLM RECORDATION SERIAL NUMBER |
|---|
| AMC 427881 |
| |
| |
| |
| 7 2 3 |
| HOENIX. |
| AUG AUG |
| × 2 5 5 5 5 5 5 5 5 5 5 5 5 5 5 5 5 5 5 |
| |
| RIZ D |
| 0 X T |
| If of Miller |
| (Owner's Signature) |
| 110W AZ 86944 |
| City) (State) (Zip Code) |
| ent P. Pushinailis |
| (Owner's Signature) |
| ON PALE 114 1846/ |
| City) (State) (Zip Code) |
| |
| (Owner's Signature) |
| City) (State) (Zip Code) |
| |
| (Owner's Signature) |
| City) (State) (Zip Code) |
| |
| |

Milk to 135 - new

RECEIVED
BLM AZ STATE OFFICE

2019 AUG 28 P 2: 56

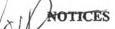
PHOENIX, ARIZONA

Sign Dencent O walnustes

THAT I AM LIGTED BY LOCATOR ANTHE HOLTHORIZED AND DWARE
THAT I AM LIGTED BY BLOCATOR ANTHE LATING TOR MOLAY BEING
TOR MY OWN SCHI-INTEREST AND IN GOOD TOITH, I
TOR MY OWN SCHI-INTEREST AND IN GOOD TOITH, I
TOR MY OWN SCHI-INTEREST AND IN GOOD TOITH, I
TOR MY OWN SCHI-INTEREST AND IN GOOD TOITH, I
TOR MY OWN SCHI-INTEREST AND IN GOOD TOITH, I
ACREBAGE THEY DEING
ACREBAGE THEY ARENOT CATTILED TO IN GOOD ROTHORS
WITH THE LOCATED ONTO LATITED TO IN GOOD ROTHORS

14 Reply To 3800 (9310) PB

SISTUNDATE PA 18407 VINCENT P. PUSTINAITIS



The Privacy Act and 43 CFR 2.48(d) require that you be furnished the following information in connection with the information requested by this form.

AUTHORITY: 30 U.S.C. 28f and 43 CFR part 3835 permit collection of the information requested by this form.

PRINCIPAL PURPOSE: The BLM will use the information you provide to verify that the owner(s) (claimants(s)) of a mining claim has/have complied with 30 U.S.C. 28f and 43 CFR part 3835 and is/are entitled to perform assessment work in lieu of paying the maintenance fee for the mining claims listed on this form.

ROUTINE USES: The BLM will only disclose this information in accordance with the provisions at 43 CFR 2.56(b) and (c). EFFECT OF NOT PROVIDING INFORMATION: Disclosure of the requested information is required by 30 U.S.C. 28f and 43 CFR part 3835 for those claimants qualified to request the small miner waiver allowed. Failure to submit all the requested information or to complete this form will delay the BLM's processing of the form and may preclude the BLM's acceptance of the maintenance fee waiver request, which may result in forfeiture of the mining claim or sine by the claimant.

The Paperwork Reduction Act requires us to inform you that:

The BLM collects this information to determine whether or not you are qualified for waiver of maintenance fees.

Submission of the requested information is necessary to obtain or retain a benefit.

You do not have to respond to this or any other Federal agency-sponsored information collection unless it displays a currently valid OMB control number.

BURDEN HOURS STATEMENT: Public reporting burden for this form is estimated to average 20 minutes per response, including the time for reviewing instructions, gathering and maintaining data, and completing and reviewing the form. You may submit comments regarding the burden estimate or any other aspect of this form to: U.S. Department of the Interior, Bureau of Land Management (1004-0114), Bureau Information Collection Clearance Officer (WO-630), Mail Stop 401 LS, 1849 C St., N.W., Washington, D.C. 20240.

All-purpose Acknowledgment

| STATE OF PENNSY WIND , COUNTY | of accawang |
|--|--|
| on Avgust, 22 M, 2019 in and for said State, personally appeared, | before me, the undersigned, a Notary Public |
| VINCENT P. Pushinaitis Jr. | · · · · · · · · · · · · · · · · · · · |
| opersonally known to me -OR- oproved to me on the bas whose name(s) is/are subscribed to the within instrument executed the same in his/her/their authorized capacity(ies), instrument the person(s), or the entity upon behalf of which | and acknowledged to me that he/she/they and that by his/her/their signature(s) on the |
| WITNESS my hand and official seal. | Commonwealth of Pennsylvania-Notary Seal Juliana Wolak, Notary Public Lackawanna County My Commission Expires Janaury 26, 2022 Commission Number 1322557 |
| Name (type or printed) Name (type or printed) Name (type or printed) Ny commission expires: 01. 26. 2022 | (Seal) |

BLM AZ STATE OFFICE

2019 AUG 28 P 2: 51

PHOENIX. ARIZONA

Concension of the concension o

Michael A Kelley

28100 N. Pierce Ferry Rd

Meadview, AZ 86444

In reply to 3800 (9310) PB

AMC427887 L.M.D. Prospectors

I Michael A Kelley Authorized and am aware that I am listed as a locator on the location notice for AMC427887, I have a bona fide interest in these claims independently, for my own self-interest and in good faith I certify that these claims are in no way being located for the benefit of a company, corporation or another individual in order to gain additional acreage they are not entitled to in accordance with the law.

PHOENIX, ARIZONA
Michael A Kelley

| NOTARIAL ACKNOWLEDGEMENT STATE OF ARIZONA) COUNTY OF MOHAVE) | EDITH A. NEEDHAM Notary Public - State of Arizona MOHAVE COUNTY My Committeeion Expiress June 16, 2022 |
|---|--|
| On this 24 day of August 20 19, before the person who he or she claims to be, and acknowledged that | ore me personally appeared |
| TYPE/TITLE: AMC427887 LMO Prospectors | DATE OF DOCUMENT: 8 - 24 19 |

(OTHER THAN THOSE NAMED IN THE NOTARIAL CERTIFICATE.)

United States Department of the Interior Bureau of Land Management

DIV OF LANDS, MINRLS & ENERGY ONE N CENTRAL AVE PHOENIX, AZ 85004 -4427 Phone: 602-417-9200

| | | Red | eipt | | |
|----|----|-----|------|-----|--|
| No | o: | | 4339 | 242 | |

Transaction #: 4456074

Date of Transaction: 12/20/2018

CUSTOMER:

LAURA GEORGE PEZZA 19321 E CACTUS WAY

BLACK CANYON CITY, AZ 85324-8754 US

| LINE # | QTY | DESCRIPTION | REMARKS | UNIT PRICE | TOTAL |
|-----------|------|---|------------|---------------|---------|
| 1 | 1.00 | LOCATABLE MINERALS / MINING CLAIMS- NOT NEW-UNADJUD,ONE AUTH NO. ONLY / MINING CLAIM MONEY RECEIVED CASES: AMC427887/\$15.00 | POL 2018/1 | - n/a - | 15.00 |
| | | | TOTA | AL: | \$15.00 |

| | PAYMENT INFORMA | ATION | |
|--|---|---------------|------------|
| 1 AMOUNT: | 15.00 | POSTMARKED: | N/A |
| TYPE: | CHECK | RECEIVED: | 12/20/2018 |
| CHECK NO: | 2164 | | |
| | PEZZA, LAURA GEORGE 19321 E CACTUS WAY | , | |
| \$1.00 M M M M M M M M M M M M M M M M M M | BLACK CANYON CITY AZ | 85324-8754 US | |

| REMARKS | |
|---------|--|
| | |

This receipt was generated by the automated BLM Collections and Billing System and is a paper representation of a portion of the official electronic record contained therein.

| AMC# | DATE CLOSED | REMARKS |
|--------|-------------|---------|
| 427887 | | |
| | | |
| | | |
| | | |
| ļ | | |
| | | |
| | | |
| | | |
| | | |
| | | |
| | | |
| | | |
| | | |
| | | |
| | | |
| | | |
| | | |
| | | |
| | | |

United States Department of the Interior Bureau of Land Management

LANDS/RECREATION & PLANNING ONE N CENTRAL AVE PHOENIX, AZ 85004 -2203 Phone: 602-417-9200



No:

3011879

| Transaction #: 3101697 Date of Transaction: 04/16/2014 | |
|---|-----------|
| | CUSTOMER: |
| LAURA G PEZZA 28100 N PIERCE FERRY RD MEADVIEW,AZ 86444-1813 US | |

| LINE # | QTY | DESCRIPTION | REMARKS | UNIT PRICE | TOTAL |
|-----------|-----------------|--|---------|---------------|--------|
| 1 | 1.00 | LOCATABLE MINERALS / MINING CLAIMS- NEW,UNADJUD, ONE OR MORE AUTH NOS / NEW MINING CLAIM LOCATION FEE \$34 CASES: AMC427887/\$34.00 | | - n/a - | 34.00 |
| 2 | | LOCATABLE MINERALS / MINING CLAIMS- NEW,UNADJUD, ONE OR MORE AUTH NOS / NEW MINING CLAIM PROCESSING FEE CASES: AMC427887/\$20.00 | | - n/a - | 20.00 |
| 3 | | LOCATABLE MINERALS / MINING CLAIMS- NEW,UNADJUD, ONE OR MORE AUTH NOS / NEW MINING CLAIM MAINT FEE \$140 CASES: AMC427887/\$140.00 | | - n/a - | 140.00 |
| 4 | | LOCATABLE MINERALS / MINING CLAIMS- NOT NEW-UNADJUD,ONE AUTH NO. ONLY / MINING CLAIM MONEY RECEIVED CASES: AMC427887/\$420.00 | | - n/a - | 420.00 |
| | TOTAL: \$614.00 | | | | |

| PAYMENT INFORMATION | | | | | | |
|---------------------|-----------|--|-------------|------------|--|--|
| 1 | AMOUNT: | 614.00 | POSTMARKED: | N/A | | |
| | TYPE: | CHECK | RECEIVED: | 04/16/2014 | | |
| | CHECK NO: | D: 2170 | | | | |
| | 11 | GEORGE, LAURA PEZZA 833 ALDER ST CHICO CA 95928 US | | | | |

| REMARKS | |
|---------|--|
|---------|--|

This receipt was generated by the automated BLM Collections and Billing System and is a paper representation of a portion of the official electronic record contained therein.

NOTICE!!

These documents have been scanned!

Do not place un-scanned documents beneath this notice!

Do not remove this notice from this file!

GPO Jacket No. 560-102 Print Order 61540 Rise Business Services, LLC Job=AZ15 6/24/2019



Box Number= AZ15127



Claim Begin-End: AMC427887-AMC427887

2 Correspondence



427887

Authorized Date 02/13/2017

Instructions to Accounts AZBLM REFUND \$10 TO MICHAEL KELLEY FOR OVERPAYMENT OF PROCESSING FEES AMC427887 RECEIPT#3725588 AT

Login ID2393 Entry Date02/13/2017 Total Amount\$10.00

| | SENDER: COMPLETE THIS SECTION | COMPLETE THIS SECTION ON DELIVERY |
|--|--|---|
| | Complete items 1, 2, and 3. Also complete item 4 if Restricted Delivery is desired. Print your name and address on the reverse so that we can return the card to you. | A. Signature Agent Addressee |
| | Attach this card to the back of the mailpiece, or on the front if space permits. | B. Received by (Printed Name) C. Date of Delivery |
| | 1. Article Addressed to: | D. Is delivery address different from item 1? ☐ Yes If YES, enter delivery address below: ☐ No |
| | LAURA GEORGE PEZZA 3145 E FLAMINGO RD APT 1073 LAS VEGAS, NV 89121-4355 | |
| | 9310/PB/AMC427887 | 3. Service Type ☐ Certified Mail® ☐ Priority Mail Express™ ☐ Registered ☐ Return Receipt for Merchandise ☐ Insured Mail ☐ Collect on Delivery |
| | | 4. Restricted Delivery? (Extra Fee) ☐ Yes |
| | 2. Article Number 7014 26 (Transfer from service label) | 370 0000 7991 9903 |
| | PS Form 3811, July 2013 Domestic Retu | urn Receipt |

DECKT HINDERSTEINE

RETURN TO SENDER UNCLAIMED UNARCE TO FORWARD

ST/TZ/8000

SOT DE TOS

MIXIE

4/7

041711101433

US OFFICIAL MAIL \$ 300 Penalty For Private Use ZIP 85004

3EZ 90\$

RST-CLASS MAIL



neopost^M 07/28/2015 **US POSTAGE** LAURA GEORGE PEZZA 3145 E FLAMINGO RD APT 1073 5145 E FLAMINGO RD APT 1073

EOPP 1PP7 0000 0785 4107



PHOENIX, ARIZONA

Official Business Penalty for Private Use, \$300

Bureau of Land Management Arizona State Office 1 North Central Avenue, Suite 800 Phoenix, Arizona 85004

DEPARTMENT OF THE INTERIOR

CEKIILIED MAIL®



United States Department of the Interior

BUREAU OF LAND MANAGEMENT Arizona State Office One North Central Avenue, Suite 800

One North Central Avenue, Suite 80 Phoenix, Arizona 85004-4427 www.blm.gov/az/



JUL 2 7 2015

In Reply Refer To: 3800 (9310) PB AMC427887

CERTIFIED MAIL - RETURN RECEIPT REQUESTED NO. 7014 2870 0000 7991 9903

NOTICE

LAURA GEORGE PEZZA

:

This Notice Affects the Claims

3145 E FLAMINGO RD APT 1073

Shown in the Block Below.

LAS VEGAS, NV 89121-4355

:

AMC427887 L.M.D. PROSPECTORS

Locator Requirements for Association Placer Mining Claims
Additional Information Required

The Bureau of Land Management (BLM) Arizona State Office received the location notice(s) for the association placer mining claim(s) listed above. You are included as a locator of the claim(s).

You must be qualified to locate an association placer mining claim and your mining claim must conform to the requirements of Federal law, 30 U.S.C. 35, 36, and regulations at 43 CFR 3832.22. These laws allow the location of placer mining claims greater than 20 acres so long as each of the locators has a bona fide interest in the claims, and has located the claims independently, for their own self-interest, and in good faith. The law is well established that a person cannot use the names of his friends, relatives, employees or club members as locators in order to locate for his own benefit a greater area of placer ground than is allowable by law. A company or corporation is considered to be one entity, entitled to locate claims of no more than 20 acres in size. Any claim located using dummy locators is not a valid mining claim.

By recording these location notices with the BLM you are representing to the United States government that you meet the qualifications for locating an association placer claim and that you are not using the names of other persons as dummy locators to locate more than 20 acres per claim for your own benefit. In accordance with 43 CFR 3830.9, if you file a document that you know contains false, erroneous, or fictitious information or statements, you may be subject to criminal penalties under 18 U.S.C. 1001 and 43 U.S.C. 1212. The maximum penalty is 5 years in prison and/or a fine of \$250,000.

In accordance with 43 CFR 1822.10, all documents required to be filed with the BLM must contain the applicant's (claimant's) legal name and current address. Additionally, 43 CFR 3833.11 (b)(2) requires that a certificate of location of a mining claim or site contain the names and current mailing addresses of the locators of the claim.

In accordance with 43 CFR 3830.3, an agent may locate mining claims on your behalf as long as they are duly constituted and appointed.

Before we can complete the recordation of your association placer mining claims, we will need the following information:

A signed and notarized statement from each claimant that says: "I (enter claimants' name) authorized and am aware that I am listed as a locator on the location notice for AMC (enter claim numbers). I have a bona fide interest in these claims and I located the claims independently, for my own self-interest and in good faith. I certify that these claims are in no way being located for the benefit of a company, corporation, or another individual in order to gain additional acreage they are not entitled to in accordance with the law."

The claimants of the above named mining claim(s) are hereby afforded 30 days from receipt of this Notice in which to furnish the requested information. Failure to do so will subject the recordation of these claims to further adjudication which may result in a partial rejection of the recordation and a reduction in acreage claimed.

If, after reviewing the information in this letter you determine that you do not, in fact, qualify to locate an association placer mining claim, please relinquish the association placer mining claims and relocate as an individual placer mining claim under 43 CFR 3832.22(b).

In accordance with 43 CFR 3833.33, you may transfer, sell, or otherwise convey an association placer mining claim at any time to an equal or greater number of mining claimants. If you want to transfer an association placer claim to an individual or an association that is smaller in number than the association that located the claim, a) you must have discovered a valuable mineral deposit before the transfer (documentation will be requested); or b) upon notice from the BLM, you must reduce the acreage of the claim, if necessary, so that you meet the 20-acre per locator limit. Per 43 CFR 3830.5, a discovery means that you have found a valuable mineral deposit. Any association placer claim transferred that does not meet these requirements is not a valid mining claim.

If you have any questions please contact Pauline Brown at 602-417-9360.

Sincerely,

Rebecca Heick

VJSanct

Acting Deputy State Director
Division of Lands and Minerals

Locator and Transfer Requirements for Association Placer Wining Claims

You must be qualified to locate an association placer mining claim and your mining claim must conform to the requirements of Federal law, 30 U.S.C. 35, 36, and regulations at 43 CFR 3832.22. These laws allow the location of placer mining claims greater than 20 acres so long as each of the locators has a bona fide interest in the claims, and has located the claims independently, for their own self-interest, and in good faith. The law is well established that a person cannot use the names of his friends, relatives, or employees as dummy locators in order to locate for his own benefit a greater area of placer ground than is allowable by law. Any claim located using dummy locators is not a valid mining claim.

By recording location notices for association placer mining claims with BLM you are representing to the United States government that you meet the qualifications for locating an association placer claim and that you are not using the names of other persons as dummy locators to locate more than 20 acres per claim for your own benefit. In accordance with 43 CFR 3830.9, if you file a document that you know contains false, erroneous, or fictitious information or statements, you may be subject to criminal penalties under 18 U.S.C. 1001 and 43 U.S.C. 1212. The maximum penalty is 5 years in prison and/or a fine of \$250,000.

In accordance with 43CFR 1822.10, all documents required to be filed with the Bureau of Land Management must contain the applicant's (claimant's) legal name and current address. Additionally, 43 CFR 3833.11 (b)(2) requires that a certificate of location of a mining claim or site contain the names and current mailing addresses of the locators of the claim.

Before we can complete the recordation of any association placer mining claims, we will need the following information:

- A location notice must be signed. Please ensure that at least one of the locators or an agent signs the location notice.
- A current mailing address for each claimant listed on the location notice
- A signed and notarized statement from each claimant that says: "I (enter claimants name) authorized and am aware that I am listed as a locator on the location notice for AMC (enter claim numbers). I have a bona fide interest in these claims and I located the claims independently, for my own self-interest and in good faith. I certify that these claims are in no way being located for the benefit of a company, corporation, or another individual in order to gain additional acreage they are not entitled to in accordance with the law."
- A legal document from each claimant (such as a notarized power of attorney) showing that the person signing the location notice is the agent or authorized representative of the persons named on the location notice.
- Each entity signing on behalf of a company named on the location notice(s) must submit evidence (such as a copy of the articles of incorporation or other official document filed with the State under whose laws the company is organized) showing they have the authority to represent the company when signing official documents, and in what capacity they represent the company.

In accordance with 43 CFR 3833.33, you may transfer, sell, or otherwise convey an association placer mining claim at any time to an equal or greater number of mining claimants. If you want to transfer an association placer claim to an individual or an association that is smaller in number than the association that located the claim you – a) must have discovered a valuable mineral deposit before the transfer; or b) upon notice from BLM, you must reduce the acreage of the claim, if necessary, so that you meet the 20-acre per locator limit.

Per 43 CFR 3830.5, a discovery means that you have found a valuable mineral deposit. Any association placer claim transferred that does not meet these requirements is not a valid mining claim.

Updated 6/1/2015

SENDER: COMPLETE THIS SECTION COMPLETE THIS SECTION ON DELIVERY Complete items 1, 2, and 3, Also complete item 4 if Restricted Delivery is desired. ☐ Agent Print your name and address on the reverse ☐ Addressee so that we can return the card to you. RECEIVED C. Date of Delivery Attach this card to the back of the mailpiece, or on the front if space permits. D. ts delivery address different from item 1? 1. Article Addressed to: ☐ No If YES, enter delivery address below: 2015 AUG 12 P 2: 35 MICHAEL A KELLEY 28100 N PIERCE FERRY RD MEADVIEW, AZ 86444-1813 PHOENIX, ARIZONA 9310/PB/AMC427887 3. Service Type ☐ Certified Mail® □ Priority Mail Express™ ☐ Registered ☐ Return Receipt for Merchandise ☐ Insured Mail ☐ Collect on Delivery 4. Restricted Delivery? (Extra Fee) ☐ Yes 2. Article Number 7014 2870 0000 7991 9897 (Transfer from service label) PS Form 3811, July 2013 Domestic Return Receipt

UNITED STATES POSTAL SERVICE AZ 852 10 AL/G 15

43K4 11 3



First-Class Mail Postage & Fees Paid USPS Permit No. G-10

• Sender: Please print your name, address, and ZIP+4® in this box®

UNITED STATES
DEPARTMENT OF THE INTERIOR
Bureau of Land Management
Arizona State Office
One N. Central Avenue, Suite 800
Phoenix, AZ 85004-4427

րդուՄիրդՄիրդենոիկիլելՄիրելՄիրելՄիրելՈրդՄիՄի



United States Department of the Interior

BUREAU OF LAND MANAGEMENT

Arizona State Office One North Central Avenue, Suite 800 Phoenix, Arizona 85004-4427

JUL 2 7 2015

www.blm.gov/az/

In Reply Refer To:

CERTIFIED MAIL - RETURN RECEIPT REQUESTED NO. 7014 2870 0000 7991 9897

MICHAEL A KELLEY 28100 N PIERCE FERRY RD MEADVIEW, AZ 86444-1813

This Notice Affects the Claims Shown in the Block Below.

Ph #928 - 925 - 4528 (8-25-15) e 3:22p) will be sending in Statements.

AMC427887 L.M.D. PROSPECTORS

Locator Requirements for Association Placer Mining Claims Additional Information Required

The Bureau of Land Management (BLM) Arizona State Office received the location notice(s) for the association placer mining claim(s) listed above. You are included as a locator of the claim(s).

You must be qualified to locate an association placer mining claim and your mining claim must conform to the requirements of Federal law, 30 U.S.C. 35, 36, and regulations at 43 CFR 3832.22. These laws allow the location of placer mining claims greater than 20 acres so long as each of the locators has a bona fide interest in the claims, and has located the claims independently, for their own self-interest, and in good faith. The law is well established that a person cannot use the names of his friends, relatives, employees or club members as locators in order to locate for his own benefit a greater area of placer ground than is allowable by law. A company or corporation is considered to be one entity, entitled to locate claims of no more than 20 acres in size. Any claim located using dummy locators is not a valid mining claim.

By recording these location notices with the BLM you are representing to the United States government that you meet the qualifications for locating an association placer claim and that you are not using the names of other persons as dummy locators to locate more than 20 acres per claim for your own benefit. In accordance with 43 CFR 3830.9, if you file a document that you know contains false, erroneous, or fictitious information or statements, you may be subject to criminal penalties under 18 U.S.C. 1001 and 43 U.S.C. 1212. The maximum penalty is 5 years in prison and/or a fine of \$250,000.

DD 9/5/15

In accordance with 43 CFR 1822.10, all documents required to be filed with the BLM must contain the applicant's (claimant's) legal name and current address. Additionally, 43 CFR 3833.11 (b)(2) requires that a certificate of location of a mining claim or site contain the names and current mailing addresses of the locators of the claim.

In accordance with 43 CFR 3830.3, an agent may locate mining claims on your behalf as long as they are duly constituted and appointed.

Before we can complete the recordation of your association placer mining claims, we will need the following information:

A signed and notarized statement from each claimant that says: "I (enter claimants' name) authorized and am aware that I am listed as a locator on the location notice for AMC (enter claim numbers). I have a bona fide interest in these claims and I located the claims independently, for my own self-interest and in good faith. I certify that these claims are in no way being located for the benefit of a company, corporation, or another individual in order to gain additional acreage they are not entitled to in accordance with the law."

The claimants of the above named mining claim(s) are hereby afforded 30 days from receipt of this Notice in which to furnish the requested information. Failure to do so will subject the recordation of these claims to further adjudication which may result in a partial rejection of the recordation and a reduction in acreage claimed.

If, after reviewing the information in this letter you determine that you do not, in fact, qualify to locate an association placer mining claim, please relinquish the association placer mining claims and relocate as an individual placer mining claim under 43 CFR 3832.22(b).

In accordance with 43 CFR 3833.33, you may transfer, sell, or otherwise convey an association placer mining claim at any time to an equal or greater number of mining claimants. If you want to transfer an association placer claim to an individual or an association that is smaller in number than the association that located the claim, a) you must have discovered a valuable mineral deposit before the transfer (documentation will be requested); or b) upon notice from the BLM, you must reduce the acreage of the claim, if necessary, so that you meet the 20-acre per locator limit. Per 43 CFR 3830.5, a discovery means that you have found a valuable mineral deposit. Any association placer claim transferred that does not meet these requirements is not a valid mining claim.

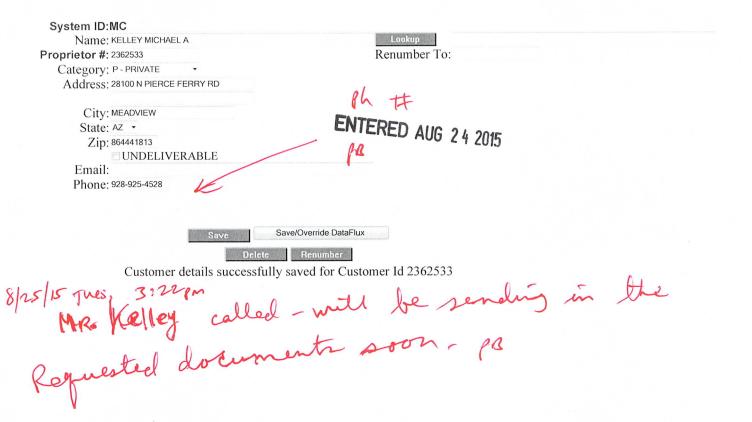
If you have any questions please contact Pauline Brown at 602-417-9360.

Sincerely,

Rebecca Heick

Acting Deputy State Director Division of Lands and Minerals

Customer Name Update Screen



| SENDER: COMPLETE THIS SECTION | COMPLETE THIS SECTION ON DELIVERY | | | |
|---|--|--|--|--|
| Complete items 1, 2, and 3. Also complete item 4 if Restricted Delivery is desired. Print your name and address on the reverse so that we can return the card to you. Attach this card to the back of the mailpiece, or on the front if space permits. Article Addressed to: VINCE PUSHINAITIS PO BOX 774 MEADVIEW, AZ 86444-0774 | A. Signature X. Zerco Les Received Agent B. Received by (Printed Name) C. Date of Delivery A. Series of Market Series C. Date of Delivery C. Date of D | | | |
| 9310/PB/AMC427887 | 3. Service Type ☐ Certified Mail® ☐ Priority Mail Express™ ☐ Registered ☐ Return Receipt for Merchandise ☐ Insured Mail ☐ Collect on Delivery 4. Restricted Delivery? (Extra Fee) ☐ Yes | | | |
| 2. Article Number 7014 | 2870 0000 7991 9880 | | | |
| PS Form 3811, July 2013 Domestic Return Receipt DD - 9 2 15 | | | | |

United States Postal Service

NV BEO

OM AUG 15

First-Class Mail Postage & Fees Paid USPS Permit No. G-10

• Sender: Please print your name, address, and ZIP+4® in this box•

UNITED STATES
DEPARTMENT OF THE INTERIOR
Bureau of Land Management
Arizona State Office
One N. Central Avenue, Suite 800
Phoenix, AZ 85004-4427



United States Department of the Interior


BUREAU OF LAND MANAGEMENT

Arizona State Office

One North Central Avenue, Suite 800 Phoenix, Arizona 85004-4427

www.blm.gov/az/ JUL 2 7 2015

In Reply Refer To: 3800 (9310) PB AMC427887



CERTIFIED MAIL - RETURN RECEIPT REQUESTED NO. 7014 2870 0000 7991 9880

NOTICE

VINCE PUSHINAITIS

PO BOX 774

MEADVIEW, AZ 86444-0774

This Notice Affects the Claims

Shown in the Block Below.

AMC427887 L.M.D. PROSPECTORS

Locator Requirements for Association Placer Mining Claims Additional Information Required

The Bureau of Land Management (BLM) Arizona State Office received the location notice(s) for the association placer mining claim(s) listed above. You are included as a locator of the claim(s).

You must be qualified to locate an association placer mining claim and your mining claim must conform to the requirements of Federal law, 30 U.S.C. 35, 36, and regulations at 43 CFR 3832.22. These laws allow the location of placer mining claims greater than 20 acres so long as each of the locators has a bona fide interest in the claims, and has located the claims independently, for their own self-interest, and in good faith. The law is well established that a person cannot use the names of his friends, relatives, employees or club members as locators in order to locate for his own benefit a greater area of placer ground than is allowable by law. A company or corporation is considered to be one entity, entitled to locate claims of no more than 20 acres in size. Any claim located using dummy locators is not a valid mining claim.

By recording these location notices with the BLM you are representing to the United States government that you meet the qualifications for locating an association placer claim and that you are not using the names of other persons as dummy locators to locate more than 20 acres per claim for your own benefit. In accordance with 43 CFR 3830.9, if you file a document that you know contains false, erroneous, or fictitious information or statements, you may be subject to criminal penalties under 18 U.S.C. 1001 and 43 U.S.C. 1212. The maximum penalty is 5 years in prison and/or a fine of \$250,000.

.... DO 9/2/15

In accordance with 43 CFR 1822.10, all documents required to be filed with the BLM must contain the applicant's (claimant's) legal name and current address. Additionally, 43 CFR 3833.11 (b)(2) requires that a certificate of location of a mining claim or site contain the names and current mailing addresses of the locators of the claim.

In accordance with 43 CFR 3830.3, an agent may locate mining claims on your behalf as long as they are duly constituted and appointed.

Before we can complete the recordation of your association placer mining claims, we will need the following information:

A signed and notarized statement from each claimant that says: "I (enter claimants' name) authorized and am aware that I am listed as a locator on the location notice for AMC (enter claim numbers). I have a bona fide interest in these claims and I located the claims independently, for my own self-interest and in good faith. I certify that these claims are in no way being located for the benefit of a company, corporation, or another individual in order to gain additional acreage they are not entitled to in accordance with the law."

The claimants of the above named mining claim(s) are hereby afforded 30 days from receipt of this Notice in which to furnish the requested information. Failure to do so will subject the recordation of these claims to further adjudication which may result in a partial rejection of the recordation and a reduction in acreage claimed.

If, after reviewing the information in this letter you determine that you do not, in fact, qualify to locate an association placer mining claim, please relinquish the association placer mining claims and relocate as an individual placer mining claim under 43 CFR 3832.22(b).

In accordance with 43 CFR 3833.33, you may transfer, sell, or otherwise convey an association placer mining claim at any time to an equal or greater number of mining claimants. If you want to transfer an association placer claim to an individual or an association that is smaller in number than the association that located the claim, a) you must have discovered a valuable mineral deposit before the transfer (documentation will be requested); or b) upon notice from the BLM, you must reduce the acreage of the claim, if necessary, so that you meet the 20-acre per locator limit. Per 43 CFR 3830.5, a discovery means that you have found a valuable mineral deposit. Any association placer claim transferred that does not meet these requirements is not a valid mining claim.

If you have any questions please contact Pauline Brown at 602-417-9360.

Sincerely.

Rebecca Heick

VJSanct

Acting Deputy State Director Division of Lands and Minerals

| SENDER: COMPLETE THIS SECTION | COMPLETE THIS SECTION ON DELIVERY | |
|--|--|--|
| Complete items 1, 2, and 3. Also complete item 4 if Restricted Delivery is desired. Print your name and address on the reverse so that we can return the card to you. Attach this card to the back of the mailpiece, or on the front if space permits. | A. Signature X Agent Address B. Received by Printed Name) C. Date of Delivery D. Is delivery address different from Item 1? Yes If YES, enter delivery address below: No 2015 AUG - b P 2: 4 | |
| 1. Article Addressed to: DOMINICK PEZZA 6600 COASTAL-BREEZE CT LAS VEGAS, NV 89108-4353 | | |
| 9310/PB/AMC427887 | 3. Service Type ☐ Certified Mail® ☐ Priority Mail Express™ ☐ Registered ☐ Return Receipt for Merchandise ☐ Insured Mail ☐ Collect on Delivery 4. Restricted Delivery? (Extra Fee) ☐ Yes | |
| 2. Article Number (Transfer from service label) 7014 287 | 0 0000 7991 4910 | |
| PS Form 3811, July 2013 Domestic Ret | urn Receipt Dp 9/2/15 | |

UNITED STATES POSTAL SERVICE



First-Class Mail
Postage & Fees Paid
USPS
Permit No. G-10

• Sender: Please print your name, address, and ZIP+4® in this box®

UNITED STATES
DEPARTMENT OF THE INTERIOR
Bureau of Land Management
Arizona State Office
One N. Central Avenue, Suite 800
Phoenix, AZ 85004-4427



United States Department of the Interior

BUREAU OF LAND MANAGEMENT

Arizona State Office
One North Central Avenue, Suite 800
Phoenix, Arizona 85004-4427
www.blm.gov/az/

JUL 2 7 2015

In Reply Refer To: 3800 (9310) PB AMC427887

CERTIFIED MAIL - RETURN RECEIPT REQUESTED NO. 7014 2870 0000 7991 9910

<u>NOTICE</u>

DOMINICK PEZZA

6600 COASTAL BREEZE CT

LAS VEGAS, NV 89108-4353

This Notice Affects the Claims

Shown in the Block Below.

AMC427887 L.M.D. PROSPECTORS 8-31-15 Statement pereured, ps

Locator Requirements for Association Placer Mining Claims Additional Information Required

The Bureau of Land Management (BLM) Arizona State Office received the location notice(s) for the association placer mining claim(s) listed above. You are included as a locator of the claim(s).

You must be qualified to locate an association placer mining claim and your mining claim must conform to the requirements of Federal law, 30 U.S.C. 35, 36, and regulations at 43 CFR 3832.22. These laws allow the location of placer mining claims greater than 20 acres so long as each of the locators has a bona fide interest in the claims, and has located the claims independently, for their own self-interest, and in good faith. The law is well established that a person cannot use the names of his friends, relatives, employees or club members as locators in order to locate for his own benefit a greater area of placer ground than is allowable by law. A company or corporation is considered to be one entity, entitled to locate claims of no more than 20 acres in size. Any claim located using dummy locators is not a valid mining claim.

By recording these location notices with the BLM you are representing to the United States government that you meet the qualifications for locating an association placer claim and that you are not using the names of other persons as dummy locators to locate more than 20 acres per claim for your own benefit. In accordance with 43 CFR 3830.9, if you file a document that you know contains false, erroneous, or fictitious information or statements, you may be subject to criminal penalties under 18 U.S.C. 1001 and 43 U.S.C. 1212. The maximum penalty is 5 years in prison and/or a fine of \$250,000.

.... Do 9/2/15

In accordance with 43 CFR 1822.10, all documents required to be filed with the BLM must contain the applicant's (claimant's) legal name and current address. Additionally, 43 CFR 3833.11 (b)(2) requires that a certificate of location of a mining claim or site contain the names and current mailing addresses of the locators of the claim.

In accordance with 43 CFR 3830.3, an agent may locate mining claims on your behalf as long as they are duly constituted and appointed.

Before we can complete the recordation of your association placer mining claims, we will need the following information:

A signed and notarized statement from each claimant that says: "I (enter claimants' name) authorized and am aware that I am listed as a locator on the location notice for AMC (enter claim numbers). I have a bona fide interest in these claims and I located the claims independently, for my own self-interest and in good faith. I certify that these claims are in no way being located for the benefit of a company, corporation, or another individual in order to gain additional acreage they are not entitled to in accordance with the law."

The claimants of the above named mining claim(s) are hereby afforded 30 days from receipt of this Notice in which to furnish the requested information. Failure to do so will subject the recordation of these claims to further adjudication which may result in a partial rejection of the recordation and a reduction in acreage claimed.

If, after reviewing the information in this letter you determine that you do not, in fact, qualify to locate an association placer mining claim, please relinquish the association placer mining claims and relocate as an individual placer mining claim under 43 CFR 3832.22(b).

In accordance with 43 CFR 3833.33, you may transfer, sell, or otherwise convey an association placer mining claim at any time to an equal or greater number of mining claimants. If you want to transfer an association placer claim to an individual or an association that is smaller in number than the association that located the claim, a) you must have discovered a valuable mineral deposit before the transfer (documentation will be requested); or b) upon notice from the BLM, you must reduce the acreage of the claim, if necessary, so that you meet the 20-acre per locator limit. Per 43 CFR 3830.5, a discovery means that you have found a valuable mineral deposit. Any association placer claim transferred that does not meet these requirements is not a valid mining claim.

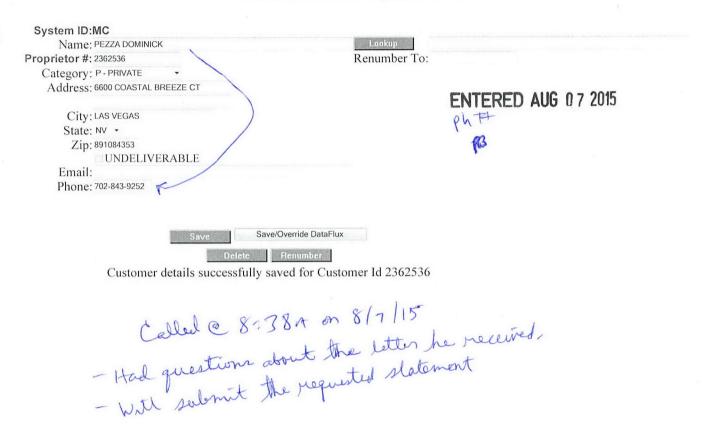
If you have any questions please contact Pauline Brown at 602-417-9360.

Sincerely,

Rebecca Heick

Acting Deputy State Director Division of Lands and Minerals

Customer Name Update Screen





United States Department of the Interior

BUREAU OF LAND MANAGEMENT

Arizona State Office One North Central Avenue, Suite 800 Phoenix, Arizona 85004-4427 www.blm.gov/az/



JUL 2 7 2015

In Reply Refer To: 3800 (9310) PB AMC427887

CERTIFIED MAIL - RETURN RECEIPT REQUESTED NO. 7014 2870 0000 7991 9903

NOTICE

LAURA GEORGE PEZZA 3145 E FLAMINGO RD APT 1073 LAS VEGAS, NV 89121-4355 This Notice Affects the Claims Shown in the Block Below.

AMC427887 L.M.D. PROSPECTORS

Locator Requirements for Association Placer Mining Claims Additional Information Required

The Bureau of Land Management (BLM) Arizona State Office received the location notice(s) for the association placer mining claim(s) listed above. You are included as a locator of the claim(s).

You must be qualified to locate an association placer mining claim and your mining claim must conform to the requirements of Federal law, 30 U.S.C. 35, 36, and regulations at 43 CFR 3832.22. These laws allow the location of placer mining claims greater than 20 acres so long as each of the locators has a bona fide interest in the claims, and has located the claims independently, for their own self-interest, and in good faith. The law is well established that a person cannot use the names of his friends, relatives, employees or club members as locators in order to locate for his own benefit a greater area of placer ground than is allowable by law. A company or corporation is considered to be one entity, entitled to locate claims of no more than 20 acres in size. Any claim located using dummy locators is not a valid mining claim.

By recording these location notices with the BLM you are representing to the United States government that you meet the qualifications for locating an association placer claim and that you are not using the names of other persons as dummy locators to locate more than 20 acres per claim for your own benefit. In accordance with 43 CFR 3830.9, if you file a document that you know contains false, erroneous, or fictitious information or statements, you may be subject to criminal penalties under 18 U.S.C. 1001 and 43 U.S.C. 1212. The maximum penalty is 5 years in prison and/or a fine of \$250,000.

In accordance with 43 CFR 1822.10, all documents required to be filed with the BLM must contain the applicant's (claimant's) legal name and current address. Additionally, 43 CFR 3833.11 (b)(2) requires that a certificate of location of a mining claim or site contain the names and current mailing addresses of the locators of the claim.

In accordance with 43 CFR 3830.3, an agent may locate mining claims on your behalf as long as they are duly constituted and appointed.

Before we can complete the recordation of your association placer mining claims, we will need the following information:

A signed and notarized statement from each claimant that says: "I (enter claimants' name) authorized and am aware that I am listed as a locator on the location notice for AMC (enter claim numbers). I have a bona fide interest in these claims and I located the claims independently, for my own self-interest and in good faith. I certify that these claims are in no way being located for the benefit of a company, corporation, or another individual in order to gain additional acreage they are not entitled to in accordance with the law."

The claimants of the above named mining claim(s) are hereby afforded 30 days from receipt of this Notice in which to furnish the requested information. Failure to do so will subject the recordation of these claims to further adjudication which may result in a partial rejection of the recordation and a reduction in acreage claimed.

If, after reviewing the information in this letter you determine that you do not, in fact, qualify to locate an association placer mining claim, please relinquish the association placer mining claims and relocate as an individual placer mining claim under 43 CFR 3832.22(b).

In accordance with 43 CFR 3833.33, you may transfer, sell, or otherwise convey an association placer mining claim at any time to an equal or greater number of mining claimants. If you want to transfer an association placer claim to an individual or an association that is smaller in number than the association that located the claim, a) you must have discovered a valuable mineral deposit before the transfer (documentation will be requested); or b) upon notice from the BLM, you must reduce the acreage of the claim, if necessary, so that you meet the 20-acre per locator limit. Per 43 CFR 3830.5, a discovery means that you have found a valuable mineral deposit. Any association placer claim transferred that does not meet these requirements is not a valid mining claim.

If you have any questions please contact Pauline Brown at 602-417-9360.

Sincerely,

Rebecca Heick

VJJanet

Acting Deputy State Director
Division of Lands and Minerals

Customer Name Update Screen

| System ID:MC | |
|--------------------------------------|---|
| Name: PEZZA LAURA GEORGE | Lookup |
| Proprietor #: 2362534 | Renumber To: |
| Category: P-PRIVATE | |
| Address: 3145 E FLAMINGO RD APT 1073 | |
| City: LAS VEGAS | ENTERED AUG 0 7 2015 |
| State: NV - | |
| Zip: 891214355 | ph tr |
| UNDELIVERABLE | N. O.S. |
| Email: PEZZAGIRL@GMAIL.COM | · · · · · · · · · · · · · · · · · · · |
| Phone: 530-864-1201 | |
| Customer details successfully sa | = 1/ Acc 20 8/7/15 |
| A A | a lattery they received. |
| - Had Questions about to | quested Statement |
| 10/21/15 (3:24 p) called L | una - she did carry in her statement; she will emin |
| e a copy of it! | |

Provided by Sonia Santillan/Wo trom vendor Address corrections 5/19/15

| Adm | in | Mc Lead Case | T | | | | | | | A 44 | | | | |
|-------|--|--|--|--|-----------------------|------|-----------|-----------|--|--------------|---|-------|-------|------|
| State | The same of the sa | Ser Nr | Cust Nm | Address | City | Stat | e Zip | Move Date | Address | Address 2 | | 01-1- | 7. 6 | 7: 4 |
| AZ | AMC416357 | AMC416357 | ANDERSON LARRY | 6335 N POTTERY PL | PRESCOTT | AZ | 863058661 | | | | City | State | Zip5 | Zip4 |
| AZ | AMC425373 | AMC425373 | BENNETTO JOHN | 20218 E TONELEA TRL | MAYER | AZ | | | 20490 TIMOTHY DR | + | SOULSBYVILL | CA | 95372 | 9737 |
| AZ | AMC425294 | AMC425284 | BLUNCK PHILLIP | 260 HUDSON AVE | NAMPA | - | 863332509 | | 22119 N 36TH ST | - | PHOENIX | AZ | 85050 | 7395 |
| 12 | AWI0423234 | AIVIC423204 | BLUNCK PHILLIP | 200 HUDSON AVE | NAIVIPA | ID | 836512320 | 201412 | 6452 CHERRY LN | 1 | NAMPA | ID | 83687 | 8300 |
| 1.7 | AMC404135 | ********* | DDITTON DOLLO | 47040 5 4 1114 6 5 5 5 5 5 5 | | 1 | | | | | FOUNTAIN | | | |
| AZ | AIVIC404135 | AMC404130 | BRITTON DOUG | 17210 E HILLCREST DR | FOUNTAIN HILLS | AZ | 852686719 | 201411 | 15359 E LOTUS LN | | HILLS | AZ | 85268 | 4375 |
| l | | | | | | | | | | | FOUNTAIN | | | |
| AZ | AMC404136 | AMC404130 | BRITTON DOUG | 17210 E HILLCREST DR | FOUNTAIN HILLS | AZ | 852686719 | 201411 | 15359 E LOTUS LN | | HILLS | AZ | 85268 | 4375 |
| AZ | AMC417510 | AMC417508 | BRUNN MICHAEL | 4664 FLANDERS WAY | DENVER | CO | 802496687 | 201403 | 1181 S ZENO WAY | UNIT D | AURORA | CO | 80017 | 5726 |
| AZ | AMC417511 | AMC417508 | BRUNN MICHAEL | 4664 FLANDERS WAY | DENVER | CO | 802496687 | + | 1181 S ZENO WAY | UNIT D | AURORA | CO | 80017 | 5726 |
| AZ | AMC417512 | AMC417508 | BRUNN MICHAEL | 4664 FLANDERS WAY | DENVER | CO | 802496687 | | 1181 S ZENO WAY | UNIT D | AURORA | CO | 80017 | 5726 |
| AZ | AMC350781 | AMC350781 | BURKETT DAVID | 17007 E DARLEEN DR | LEANDER | TX | 786419616 | | 17504 W 1ST ST | UNITE | | | | |
| | | | 0011112111011110 | TOO! E DITTELE TO | CERIOLIT | 17 | 700413010 | 201411 | 17304 W 131 31 | DOV | LEANDER | TX | 78641 | 9469 |
| AZ | AMC421630 | AMC421630 | CARLING JOSH | PO BOX 1412 | BAGDAD | 47 | 000011410 | 201407 | 110.4 | BOX | 210212 | | | |
| 1,4 | 71110421000 | AIVIC42 1030 | CARLING JOSH | PU BUX 1412 | DAGDAD | AZ | 863211412 | 201407 | HC 1 | 3061 | BAGDAD | AZ | 86321 | 9706 |
| AZ | AMC421631 | 4440404000 | CARLING ICCLI | BO BOW 4440 | | 1 | | 1 | | BOX | | | | |
| AZ | AIVIC421031 | AMC421630 | CARLING JOSH | PO BOX 1412 | BAGDAD | AZ | 863211412 | 201407 | HC 1 | 3061 | BAGDAD | AZ | 86321 | 9706 |
| 1 | | | | | | | | | | BOX | | | | |
| AZ | AMC421632 | AMC421630 | CARLING JOSH | PO BOX 1412 | BAGDAD | AZ | 863211412 | 201407 | HC 1 | 3061 | BAGDAD | AZ | 86321 | 9706 |
| | | | | | | | | | | BOX | | | 1 | 1 |
| AZ | AMC424950 | AMC424950 | CARLING JOSH | PO BOX 1412 | BAGDAD | AZ | 863211412 | 201407 | HC 1 | 3061 | BAGDAD | AZ | 86321 | 9706 |
| | | | | | | | 1 | | | BOX | ייייייייייייייייייייייייייייייייייייייי | 712 | 00321 | 3700 |
| AZ | AMC424951 | AMC424950 | CARLING JOSH | PO BOX 1412 | BAGDAD | AZ | 863211412 | 201407 | HC 1 | 3061 | BACDAD | 47 | 00004 | 0700 |
| AZ | AMC429445 | AMC429445 | CHARLEBOIX HOWARD F | 4804 4TH AVE N APT 2 | GREAT FALLS | MT | 594051415 | | | 3001 | BAGDAD | AZ | 86321 | 9706 |
| AZ | AMC429446 | AMC429445 | CHARLEBOIX HOWARD F | 4804 4TH AVE N APT 2 | - | - | | | 48 COVE LN | | GREAT FALLS | MT | 59404 | 6123 |
| AZ | AMC422789 | | | | GREAT FALLS | MT | 594051415 | | 48 COVE LN | | GREAT FALLS | MT | 59404 | 6123 |
| AZ | | AMC422789 | CIESZKI TIMOTHY K | PO BOX 1 | YARNELL | AZ | 853620001 | | 419 N WASHINGTON AVE | | TITUSVILLE | FL | 32796 | 5808 |
| | AMC424569 | AMC424569 | CIESZKI TIMOTHY K | PO BOX 1 | YARNELL | AZ | 853620001 | | 419 N WASHINGTON AVE | | TITUSVILLE | FL | 32796 | 5808 |
| AZ | AMC430246 | AMC430246 | CIUMMO MICHAEL | 11433 E JUAN TABO RD | | AZ | 852555706 | 201503 | 19602 N 32ND ST | LOT 94 | PHOENIX | AZ | 85050 | 1930 |
| AZ | AMC430247 | AMC430246 | CIUMMO MICHAEL | 11433 E JUAN TABO RD | SCOTTSDALE | AZ | 852555706 | 201503 | 19602 N 32ND ST | LOT 94 | PHOENIX | AZ | 85050 | 1930 |
| AZ | AMC416910 | AMC416910 | CLARK ANDY | PO BOX 354 | SUPERIOR | AZ | 851731305 | 201409 | 53515 SUTTON PL | | MIAMI | AZ | 85539 | 9630 |
| AZ | AMC421119 | AMC421119 | CODER LANA | 2138 LYNXWOOD DR | PRESCOTT | AZ | 863015481 | | 10801 S STATE ROUTE 69 | - | MAYER | AZ | 86333 | 5804 |
| | | | | | | | 1 | | 3014 ROCKING RANCH | - | THIRTIEN | T.L | 80333 | 3804 |
| AZ | AMC420818 | AMC420818 | COUILLARD JACKIE | 11663 PINE BEACH DR | BRAINERD | MN | 564012065 | | RD SW | | DINE DIVED | MN | EC474 | 4000 |
| AZ | AMC426108 | AMC426104 | CRAWFORD SHAWN | 2630 ARNOLD DR | ELLSWORTH AFB | SD | 577064813 | | to a construction of the same | | PINE RIVER | + | 56474 | 4030 |
| - | 71110-120100 | 71110420104 | CITATIVI CITO GITAVII | 2030 ARNOLD DR | ELLOWORTH AFB | 20 | 5//004813 | 201503 | 9405 OREN THOMPSON RD | | CHARLOTTE | NC | 28213 | 7733 |
| AZ | AMC395633 | AMC395633 | DAMOUTUU ANNY | 4747 14 DADADIOE I N | OI END N. E | | | | | STE | The same and the same | | | |
| 1 | AMICSSSSS | AIVIC393033 | DAMOUTH LANNY | 4717 W PARADISE LN | GLENDALE | AZ | 853062632 | 201408 | | C122 | GLENDALE | AZ | 85308 | 3907 |
| | | | | | | | | | | STE | | | | |
| AZ | AMC395634 | AMC395633 | DAMOUTH LANNY | 4717 W PARADISE LN | GLENDALE | AZ | 853062632 | 201408 | 5350 W BELL RD | C122 | GLENDALE | AZ | 85308 | 3907 |
| AZ | | AMC428197 | DESERT GOLD DIGGERS INC | PO BOX 85358 | TUCSON | AZ | 857545358 | 201407 | PO BOX 5215 | | TUCSON | AZ | 85703 | 0215 |
| AZ | AMC428198 | AMC428197 | DESERT GOLD DIGGERS INC | PO BOX 85358 | TUCSON | AZ | 857545358 | 201407 | PO BOX 5215 | | TUCSON | AZ | 85703 | 0215 |
| AZ | AMC428199 | AMC428197 | DESERT GOLD DIGGERS INC | PO BOX 85358 | TUCSON | AZ | 857545358 | | PO BOX 5215 | | TUCSON | AZ | 85703 | 0215 |
| AZ | AMC428200 | AMC428197 | DESERT GOLD DIGGERS INC | | TUCSON | AZ | 857545358 | | PO BOX 5215 | | TUCSON | AZ | 85703 | 0215 |
| AZ | | | DESERT GOLD DIGGERS INC | The state of the s | TUCSON | AZ | 857545358 | | PO BOX 5215 | - | TUCSON | AZ | 85703 | 0215 |
| AZ | | | DESERT GOLD DIGGERS INC | | TUCSON | AZ | 857545358 | | PO BOX 5215 | | | | | |
| AZ | | | DESERT GOLD DIGGERS INC | | TUCSON | AZ | 857545358 | | | | TUCSON | AZ | 85703 | 0215 |
| AZ | | | DESERT GOLD DIGGERS INC | The contract of the contract o | | - | | | PO BOX 5215 | | TUCSON | AZ | 85703 | 0215 |
| AZ | | | | | TUCSON | AZ | 857545358 | | PO BOX 5215 | | TUCSON | AZ | 85703 | 0215 |
| AZ | | | DESERT GOLD DIGGERS INC | Particular and Company of the Compan | TUCSON | AZ | 857545358 | | PO BOX 5215 | | TUCSON | AZ | 85703 | 0215 |
| | | | DESERT GOLD DIGGERS INC | | TUCSON | AZ | 857545358 | | PO BOX 5215 | | TUCSON | AZ | 85703 | 0215 |
| AZ | | | DESERT GOLD DIGGERS INC | The second secon | TUCSON | AZ | 857545358 | 201407 | PO BOX 5215 | | TUCSON | AZ | 85703 | 0215 |
| AZ | | | DESERT GOLD DIGGERS INC | | TUCSON | AZ | 857545358 | 201407 | PO BOX 5215 | | TUCSON | AZ | 85703 | 0215 |
| AZ | | AMC428197 | DESERT GOLD DIGGERS INC | | TUCSON | AZ | 857545358 | | PO BOX 5215 | | TUCSON | AZ | 85703 | 0215 |
| AZ | AMC428286 | AMC428286 | DESERT GOLD DIGGERS INC | | TUCSON | AZ | 857545358 | | PO BOX 5215 | | TUCSON | AZ | 85703 | 0215 |
| AZ | | | DESERT GOLD DIGGERS INC | | TUCSON | AZ | 857545358 | - | PO BOX 5215 | | TUCSON | AZ | | |
| AZ | | | | | CONGRESS | AZ | 853320819 | | 251 S SCOTT DR | | | | 85703 | 0215 |
| AZ | | | | | BILLINGS | MT | | - | The state of the s | | SEQUIM | WA | 98382 | 6806 |
| AZ | + | The state of the s | | | | | 591023536 | - | 114 9TH AVE SW | | SIDNEY | MT | 59270 | 3721 |
| AZ | | THE STREET, SHARE SHARE SHOW AND ADDRESS OF THE STREET, SHARE SHOWN AND ADDRESS OF THE SHARE SHOWN | | | SEATTLE | WA | 981163916 | | The same of the sa | | GILBERT | AZ | 85295 | 2215 |
| AZ | | | | | SEATTLE | WA | 981163916 | | | APT 2069 | GILBERT | AZ | 85295 | 2215 |
| AZ | | | | | CONGRESS | | 853320999 | | 15572 E KENYON AVE | | AURORA | CO | 80013 | 2437 |
| AZ | | | | | CONGRESS | | 853320999 | | 15572 E KENYON AVE | | AURORA | CO | 80013 | 2437 |
| | | | | | LAKEWOOD | | 802273009 | | PO BOX 2428 | | CORTARO | AZ | 85652 | 2428 |
| AZ | | | | | LAKEWOOD | | 802273009 | | PO BOX 2428 | - | | AZ | 85652 | 2428 |
| AZ | | | HAHN GREGORY A | 8353 W ILIFF AVE | LAKEWOOD | CO | 802273009 | | PO BOX 2428 | | | AZ | 85652 | 2428 |
| AZ | | AMC430503 | HAHN GREGORY A | | LAKEWOOD | | 802273009 | | PO BOX 2428 | | | AZ | 85652 | 2428 |
| AZ | AMC430507 | | The state of the s | | LAKEWOOD | + | 802273009 | - | PO BOX 2428 | | | AZ | 85652 | |
| | | | | | | | | | | | LA ARTHARU | | לכחבל | 2428 |

| | | | | • | | | | | | | | | | |
|--------------|---------------|--------------|---|------------------------|---------------------|------|--|----------|----------------------|---------------|---------------|-----------------------------|-------|-------------|
| ΑZ | AMC430508 | AMC430503 | HAHN GREGORY A | 8353 W ILIFF AVE | LAKEWOOD | CO | 80227300 | 9 201504 | PO BOX 2428 | T | CORTARO | 14.7 | 05650 | 2420 |
| ΑZ | AMC430509 | AMC430503 | HAHN GREGORY A | 8353 WILIFF AVE | LAKEWOOD | co | | 9 201504 | PO BOX 2428 | | CORTARO | AZ AZ | 85652 | 2428 |
| AZ | AMC430510 | AMC430503 | HAHN GREGORY A | 8353 W ILIFF AVE | LAKEWOOD | CO | | | PO BOX 2428 | + | | | 85652 | 2428 |
| ΑZ | AMC430511 | AMC430503 | HAHN GREGORY A | 8353 W ILIFF AVE | LAKEWOOD | co | | | | - | CORTARO | AZ | 85652 | 2428 |
| AZ | AMC430512 | AMC430503 | HAHN GREGORY A | 8353 W ILIFF AVE | LAKEWOOD | co | - restriction and the second | | PO BOX 2428 | | CORTARO | AZ | 85652 | 2428 |
| AZ | AMC430513 | AMC430503 | HAHN GREGORY A | 8353 WILIFF AVE | | | | | PO BOX 2428 | 4 | CORTARO | AZ | 85652 | 2428 |
| AZ | AMC430514 | AMC430503 | | | LAKEWOOD | CO | The second secon | | PO BOX 2428 | <u> </u> | CORTARO | AZ | 85652 | 2428 |
| AZ | AMC430515 | | HAHN GREGORY A | 8353 W ILIFF AVE | LAKEWOOD | CO | | | PO BOX 2428 | | CORTARO | AZ | 85652 | 2428 |
| | | AMC430503 | HAHN GREGORY A | 8353 W ILIFF AVE | LAKEWOOD | CO | | | PO BOX 2428 | <u> </u> | CORTARO | AZ | 85652 | 2428 |
| AZ | AMC430516 | AMC430503 | HAHN GREGORY A | 8353 W ILIFF AVE | LAKEWOOD | CO | | | PO BOX 2428 | | CORTARO | AZ | 85652 | 2428 |
| AZ | AMC430517 | AMC430503 | HAHN GREGORY A | 8353 WILIFF AVE | LAKEWOOD | CO | 80227300 | 9 201504 | PO BOX 2428 | | CORTARO | AZ | 85652 | 2428 |
| AZ | AMC430518 | AMC430503 | HAHN GREGORY A | 8353 WILIFF AVE | LAKEWOOD | CO | 80227300 | 9 201504 | PO BOX 2428 | 1 | CORTARO | AZ | 85652 | 2428 |
| ΑZ | AMC424721 | AMC424720 | HARMON STEPHEN M | 1080 W 3300 S APT 1083 | SALT LAKE CITY | UT | 84119337 | 2 201407 | 2846 S 9150 W | 1 | MAGNA | UT | 84044 | 1048 |
| ΑZ | AMC424720 | AMC424720 | HOBBS MARK RAY | PO BOX 47 | WESTBY | MT | 59275004 | 7 201406 | 2506 CEDAR AVE | | GREELEY | CO | 80631 | 7918 |
| AZ | AMC424721 | AMC424720 | HOBBS MARK RAY | PO BOX 47 | WESTBY | MT | 59275004 | | 2506 CEDAR AVE | | GREELEY | co | 80631 | 7918 |
| ΑZ | AMC424723 | AMC424720 | HOBBS MARK RAY | PO BOX 47 | WESTBY | MT | 59275004 | | 2506 CEDAR AVE | | GREELEY | CO | 80631 | 7918 |
| AZ | AMC428769 | AMC428769 | HOBBS MARK RAY | PO BOX 47 | WESTBY | MT | 59275004 | | 2506 CEDAR AVE | | | | | |
| | | 1 | 110000111111111111111111111111111111111 | 1000(4) | WEGIDI | 1911 | 33273004 | 201400 | | + | GREELEY | CO | 80631 | 7918 |
| ΑZ | AMC350435 | AMC350435 | HOFFMAN JOHN J | DO POV 211 | LAVEEN | A -7 | 0500004 | | 3504 W TANNER RANCH | | | | 1 | |
| | 74110000400 | AIVICOUTOS | FIOT MIAN JOHN J | PO BOX 211 | LAVEEN | AZ | 85339021 | 201411 | RD | | QUEEN CREEK | AZ | 85142 | 3044 |
| ΑZ | AMC350436 | 4440050405 | LIOPERALLI IOURI I | | | 1 | 1 | . I . | 3504 W TANNER RANCH | | | ! | | |
| AZ | AMC350436 | AMC350435 | HOFFMAN JOHN J | PO BOX 211 | LAVEEN | AZ | 85339021 | 1 201411 | RD | 1 | QUEEN CREEK | AZ | 85142 | 3044 |
| l | | | | | | 1 | | | 3504 W TANNER RANCH | | | | 1 | |
| AZ | AMC355908 | AMC355908 | HOFFMAN JOHN J | PO BOX 211 | LAVEEN | AZ | 85339021 | 201411 | !RD | | QUEEN CREEK | AZ | 85142 | 3044 |
| | | | i | | | | | 1 | 3504 W TANNER RANCH | 7 | + | - | | |
| ΑZ | AMC356376 | AMC356376 | HOFFMAN JOHN J | PO BOX 211 | LAVEEN | ΑZ | 85339021 | 201411 | RD | : | QUEEN CREEK | Δ7 | 85142 | 3044 |
| | | | | | += 1.==11 | + | | | 3504 W TANNER RANCH | + | GOLLII CHLLIN | <u> </u> | 00142 | 3044 |
| ΑZ | AMC356377 | AMC356376 | HOFFMAN JOHN J | PO BOX 211 | LAVEEN | AZ | 85339021 | 201411 | RD | 1 | QUEEN CREEK | 4.7 | 05440 | 2044 |
| | | 1 | 1.0111001110 | TOBOXZII | LAVELIN | | 00000021 | 201411 | 3504 W TANNER RANCH | ; | QUEEN CREEK | AZ. | 85142 | 3044 |
| AZ | AMC356378 | AMC356376 | HOFFMAN JOHN J | PO BOX 211 | LAVEEN | A 7 | ะ เกียวกกการ | 201411 | | 1 | | | | 1 |
| | 71110000070 | 7480000070 | TIOT I MAIN SOLING | FUBUNZII | LAVEEN | AZ | 853390211 | 201411 | RD | | QUEEN CREEK | AZ | 85142 | 3044 |
| AZ | AMC356379 | AMC356376 | HOEEMAN IOUN I | DO DOY 211 | LANGEN | | | | 3504 W TANNER RANCH | į | | | | |
| ~ | AIVIC330379 | AIVICSSOS76 | HOFFMAN JOHN J | PO BOX 211 | LAVEEN | AZ | 853390211 | 201411 | RD | 1 | QUEEN CREEK | AZ | 85142 | 3044 |
| A -7 | ******** | **** | | | | | | į | 3504 W TANNER RANCH | | | | 1 | |
| AZ | AMC356616 | AMC356616 | HOFFMAN JOHN J | PO BOX 211 | LAVEEN | AZ | 853390211 | 201411 | RD | - | QUEEN CREEK | AZ | 85142 | 3044 |
| | i i | | | | | | | | 3504 W TANNER RANCH | | | | | T |
| AZ | AMC395803 | AMC395803 | HOFFMAN JOHN J | PO BOX 211 | LAVEEN | AZ | 853390211 | 201411 | RD | | QUEEN CREEK | A7 | 85142 | 3044 |
| | | | | | | | - | 1 | 3504 W TANNER RANCH | + | TOTAL OTTER | 1 | 00142 | - 0017 |
| AZ. | AMC395804 | AMC395803 | HOFFMAN JOHN J | PO BOX 211 | LAVEEN | ΑZ | 853390211 | 201411 | RD | | QUEEN CREEK | 47 | 85142 | 3044 |
| AZ | AMC358799 | AMC358798 | JEWELL MAUREEN | 1885 COUNTY ROAD | RIFLE | CO | 816508421 | | 5122 MOOSEHOLLOW DR | LINUTAGE | | | | |
| ΑZ | AMC364971 | AMC364971 | JEWELL MAUREEN | 1885 COUNTY ROAD | RIFLE | CO | 816508421 | | | UNIT 211 | | UT | 84310 | 6605 |
| AZ | AMC358799 | AMC358798 | JEWELL WILLIAM | + | | | | | 5122 MOOSEHOLLOW DR | UNIT 211 | EDEN | UT | 84310 | 6605 |
| AZ | AMC364971 | AMC364971 | JEWELL WILLIAM | 1885 COUNTY ROAD | RIFLE | CO | 816508421 | | 5122 MOOSEHOLLOW DR | UNIT 211 | | UT | 84310 | 6605 |
| AZ | | | | 1885 COUNTY ROAD | RIFLE | CO | 816508421 | | 5122 MOOSEHOLLOW DR | UNIT 211 | | UT | 84310 | 6605 |
| | AMC412555 | AMC412553 | JOHNSON CHRISTOPHER | 6355 GENESEE ST | LANCASTER | NY | 140869729 | | 1411 PERSIMMON WAY | | LAKELAND | FL | 33811 | 1518 |
| AZ | AMC414503 | AMC414489 | JOHNSON MARC | 2302 S DELAWARE ST | DENVER | _co | 802234321 | 201412 | 3897 N BOUSE RD | | GOLDEN VALLEY | AZ | 86413 | 9379 |
| AZ | AMC350130 | AMC350128 | JONES TIM | 4143 N 27TH ST APT 11 | PHOENIX | AZ | 850165765 | 201408 | 8202 W PICCADILLY RD | Ī | PHOENIX | ΑZ | 85033 | 3414 |
| AZ | AMC425399 | AMC425399 | KELLER CHRISTOPHER | 911 S 17TH AVE # 1 | PHOENIX | AZ | 850073507 | | 232 S 12TH AVE | 1 | PHOENIX | AZ | 85007 | 3101 |
| AZ. | AMC397857 | AMC397857 | KRISHER JOSEPH | 5326 CONGRESS AVE | MADISON | WI | 537182273 | 201409 | 885 GARDEN DR | APT 122 | SUN PRAIRIE | WI | 53590 | 4172 |
| AZ | AMC397858 | AMC397857 | KRISHER JOSEPH | 5326 CONGRESS AVE | MADISON | WI | 537182273 | | 885 GARDEN DR | APT 122 | SUN PRAIRIE | WI | 53590 | 4172 |
| AZ | AMC397859 | AMC397857 | KRISHER JOSEPH | 5326 CONGRESS AVE | MADISON | Wi | 537182273 | | 885 GARDEN DR | APT 122 | SUN PRAIRIE | WI | | |
| AZ | AMC397860 | AMC397857 | KRISHER JOSEPH | 5326 CONGRESS AVE | MADISON | WI | 537182273 | | 885 GARDEN DR | | | | 53590 | 4172 |
| AZ. | AMC417683 | AMC417680 | LATHROP DANIEL | 1594 WADSWORTH | DIXON | AAI | | | | APT 122 | | WI | 53590 | 4172 |
| AZ | AMC417683 | AMC417680 | LATHROP LISA | | 4 | II. | 610218642 | 201003 | PO BOX 762 | | AGUILA | AZ | 85320 | 0762 |
| AZ | AMC430384 | AMC430384 | | 1594 WADSWORTH | DIXON | IL | 610218642 | 201503 | PO BOX 762 | | AGUILA | AZ | 85320 | 0762 |
| | 71110-130304 | AIVIC43U384 | LATZY EDWARD J | PO BOX 4643 | QUARTZSITE | AZ | 853594643 | 201503 | 6475 BRANDYWINE DR | | | ОН | 44003 | 9209 |
| ^7 | AMO404495 | 4440404550 | | | | ŀ | | 1 | |] | FOUNTAIN | | | |
| AZ | AMC404135 | AMC404130 | MILLAY HONEY | 17210 E HILLCREST DR | FOUNTAIN HILLS | AZ | 852686719 | 201411 | 15359 E LOTUS LN | 1 | HILLS | AZ | 85268 | 4375 |
| | | | | | | | | | | | FOUNTAIN | | 1 | 1 |
| AZ | AMC404136 | AMC404130 | MILLAY HONEY | 17210 E HILLCREST DR | FOUNTAIN HILLS | ΑZ | 852686719 | 201411 | 15359 E LOTUS LN | | | AZ | 85268 | 4375 |
| AZ | AMC413507 | | MOFFETT SHAWN | 7350 W VEDA LN | KIRKLAND | AZ | 863326074 | | 602 E MADISON AVE | UNIT 26 | | WI | 53563 | 1345 |
| AZ | AMC417355 | AMC417355 | MOFFETT SHAWN | 7350 W VEDA LN | KIRKLAND | AZ | 863326074 | | 602 E MADISON AVE | | | WI | | 1345 |
| AZ | | AMC421633 | MOFFETT SHAWN | 7350 W VEDA LN | KIRKLAND | AZ | 863326074 | | 602 E MADISON AVE | | | THE RESERVE OF THE PARTY OF | 53563 | |
| | | | | | · ··· 11 x 🗀 11 7 4 | 1 4 | 303020074 | 20170/ | OUZ L WADISON AVE | | | WI | 53563 | 1345 |
| AZ. | AMC310987 | AMC310987 | MONTGOMERY GEORGETTE | 908 SELLERS DO NE | ALBUQUERQUE | NM | 071105164 | 201407 | 1000 MADEIDA DD 05 | | ALBUQUERQU | | l | 1 |
| | 1 | | THE THE PERSON OF THE | JOO OLLLLING DA NE | ALDUQUERQUE | ININ | 871125164 | ZU14U/ | 1000 MADEIRA DR SE | APT 2 | | NM | 87108 | 4648 |
| ٩Z | AMC310988 | AMC310987 | MONTGOMERY CEORGETTE | 000 0011 000 00 110 | AL DUOLIES OF TE | | 07445715 | | 1 | | ALBUQUERQU | | | |
| | / UNICO 10300 | VIAIC9 10901 | MONTGOMERY GEORGETTE | AND SELLERS DK NE | ALBUQUERQUE | NM | 871125164 | 201407 | 1000 MADEIRA DR SE | APT 2 | E | NM | 87108 | 4648 |
| | ***** | **** | | | | | ļ | | | | ALBUQUERQU | | T | 1 |
| 4Z | AMC310989 | AMC310987 | MONTGOMERY GEORGETTE | 908 SELLERS DR NE | ALBUQUERQUE | NM | 871125164 | 201407 | 1000 MADEIRA DR SE | | | NM | 87108 | 4648 |
| | | | | | | | | | | | | | | 1.0.0 |

| | | | 7 | | | | · | | | | ALBUQUEDOU | | | |
|----------|-----------|-------------|--|--|-----------------|-------|-----------|--------|------------------------|--------------|-----------------|-------|-------------|------|
| ΑZ | AMC310990 | AMC310987 | MONTGOMERY GEORGETTE | 908 SELLERS DR NE | ALBUQUERQUE | NM | 871125164 | 201407 | 1000 MADEIRA DR SE | APT 2 | ALBUQUERQU E | NM | 87108 | 4648 |
| AZ | AMC310991 | AMC310987 | MONTGOMERY GEORGETTE | 908 SELLERS DRINE | ALBUQUERQUE | NM | 871125164 | 201407 | 1000 MADEIRA DR SE | APT 2 | ALBUQUERQU E | NM | 87108 | 4648 |
| | | | morraginer aggriderie | OGG GEEEENG BITTLE | ALDOGOLINGOL | 14141 | 071120104 | 201407 | 1000 WADEINA DIN SE | ALIZ | ALBUQUERQU | IAIAI | 67106 | 4040 |
| AZ | AMC310992 | AMC310987 | MONTGOMERY GEORGETTE | 908 SELLERS DR NE | ALBUQUERQUE | NM | 871125164 | 201407 | 1000 MADEIRA DR SE | APT 2 | E ALBUQUERQU | NM | 87108 | 4648 |
| AZ | AMC311330 | AMC311330 | MONTGOMERY GEORGETTE | 908 SELLERS DR NE | ALBUQUERQUE | NM | 871125164 | 201407 | 1000 MADEIRA DR SE | APT 2 | E | NM | 87108 | 4648 |
| ΑZ | AMC311331 | AMC311330 | MONTGOMERY GEORGETTE | 908 SELLERS DR NE | ALBUQUERQUE | NM | 871125164 | 201407 | 1000 MADEIRA DR SE | APT 2 | ALBUQUERQU E | NM | 87108 | 4648 |
| AZ | AMC311332 | AMC311330 | MONTGOMERY GEORGETTE | 908 SELLERS DRINE | ALBUQUERQUE | NM | 871125164 | | 1000 MADEIRA DR SE | APT 2 | ALBUQUERQU E | NM | 87108 | 4648 |
| | | | | OGO OLLLEINO BITTLE | , LEBOGOLI (GOL | INIVI | 071120104 | 201407 | 1000 MADLINA DIN SL | UNIT | | INIVI | 67106 | 4040 |
| AZ | AMC371820 | AMC371820 | MONZON BENARDO | 878 ENTRADA PL | CHULA VISTA | CA | 919106527 | 201503 | 1338 NICOLETTE AVE | 1012 UNIT | CHULA VISTA | CA | 91913 | 3975 |
| AZ | AMC371821 | AMC371820 | MONZON BENARDO | 878 ENTRADA PL | CHULA VISTA | CA | 919106527 | 201503 | 1338 NICOLETTE AVE | 1012 | CHULA VISTA | CA | 91913 | 3975 |
| AZ | AMC412339 | AMC412339 | OLSON DAVID | 26039 EDELWEISS CIR | EVERGREEN | CO | 804395521 | 201503 | 9690 HARRISON ST | | THORNTON | СО | 80229 | 2825 |
| AZ | AMC412340 | AMC412339 | OLSON DAVID | 26039 EDELWEISS CIR | EVERGREEN | CO | 804395521 | 201503 | 9690 HARRISON ST | | THORNTON | со | 80229 | 2825 |
| AZ | AMC412341 | AMC412339 | OLSON DAVID | 26039 EDELWEISS CIR | EVERGREEN | CO | 804395521 | | 9690 HARRISON ST | + | THORNTON | со | 80229 | 2825 |
| AZ | AMC412342 | AMC412339 | OLSON DAVID | 26039 EDELWEISS CIR | EVERGREEN | CO | 804395521 | | 9690 HARRISON ST | + | THORNTON | co | 80229 | 2825 |
| AZ | AMC413133 | AMC413133 | OLSON DAVID | | EVERGREEN | CO | 804395521 | | | + | | | - | |
| AZ | AMC413134 | AMC413133 | OLSON DAVID | A PART HAS BEEN AND THE REST OF THE PARTY OF | | - | - | - | 9690 HARRISON ST | | THORNTON | со | 80229 | 2825 |
| AZ | | | + | And representation and articles the same of the form of the same o | EVERGREEN | CO | 804395521 | | 9690 HARRISON ST | - | THORNTON | СО | 80229 | 2825 |
| AZ AZ | AMC413135 | AMC413133 | + | 26039 EDELWEISS CIR | EVERGREEN | CO | 804395521 | | 9690 HARRISON ST | | THORNTON | СО | 80229 | 2825 |
| AZ | AMC413136 | AMC413133 | OLSON DAVID | 26039 EDELWEISS CIR 3450 N HUALAPAI WAY | EVERGREEN | CO | 804395521 | 201503 | 9690 HARRISON ST | | THORNTON | СО | 80229 | 2825 |
| AZ | AMC427887 | AMC427887 | PEZZA DOMINICK | UNIT 2107 | LAS VEGAS | NV | 891298088 | 201411 | COO COASTAL DREETS CT | | LACVECAC | | 00400 | 4050 |
| AZ | AMC421119 | AMC421119 | | 9295 S STEVEN TRL | KIRKLAND | | | | 6600 COASTAL BREEZE CT | - | LAS VEGAS | NV | 89108 | 4353 |
| AZ | AMC425532 | AMC425532 | | PROPERTY OF THE PROPERTY OF TH | | AZ | 863325040 | | 10801 S STATE ROUTE | | MAYER | AZ | 86333 | 5804 |
| | - | | The state of the s | 6412 W ROMA AVE | PHOENIX | AZ | 850332724 | | PO BOX 778 | | DEWEY | AZ | 86327 | 0778 |
| AZ | AMC414354 | AMC414338 | The second secon | 27523 N 17TH LN | PHOENIX | AZ | 850855312 | | 16271 N 159TH AVE | | SURPRISE | AZ | 85374 | 5715 |
| AZ | AMC414354 | AMC414338 | | 27523 N 17TH LN | PHOENIX | AZ | 850855312 | 201403 | 16271 N 159TH AVE | | SURPRISE | AZ | 85374 | 5715 |
| AZ | AMC399303 | AMC399303 | | 10920 W ALAMEDA AVE STE 207 | LAKEWOOD | СО | 802262680 | 201501 | 3948 MONTCLAIR LN | | BOULDER | со | 80301 | 6019 |
| AZ | AMC399304 | AMC399303 | 1 | 10920 W ALAMEDA AVE STE 207 | LAKEWOOD | | | | | | | | 1 | |
| 742 | AWC333304 | AIVICOSSOUS | | | LAKEWOOD | CO | 802262680 | 201501 | 3948 MONTCLAIR LN | + | BOULDER | СО | 80301 | 6019 |
| AZ | AMC402403 | AMC402403 | | 10920 W ALAMEDA AVE STE 207 | LAKEWOOD | co | 802262680 | 201501 | 3948 MONTCLAIR LN | | BOULDER | со | 80301 | 6019 |
| AZ | AMC402404 | AMC402403 | | 10920 W ALAMEDA AVE STE 207 | LAKEWOOD | CO | 802262680 | 201501 | 3948 MONTCLAIR LN | | BOLLIDED | со | 00201 | |
| | | 7 0 .02 .00 | | 10920 W ALAMEDA AVE | BULLIOOD | -00 | 002202000 | 201301 | 3348 MONTCLAIR LIV | + | BOULDER | CO | 80301 | 6019 |
| AZ | AMC402405 | AMC402403 | | STE 207 | LAKEWOOD | CO | 802262680 | 201501 | 3948 MONTCLAIR LN | | BOULDER | со | 80301 | 6019 |
| AZ | AMC403038 | AMC403038 | | 10920 W ALAMEDA AVE STE 207 | LAKEWOOD | СО | 802262680 | 201501 | 3948 MONTCLAIR LN | | BOULDER | со | 80301 | 6019 |
| | | 1 | REDSTONE RESOURCES | 10920 W ALAMEDA AVE | | | | | | | DOGEDEN | | 00301 | 0013 |
| AZ | AMC403039 | AMC403038 | The state of the s | STE 207 | LAKEWOOD | CO | 802262680 | 201501 | 3948 MONTCLAIR LN | - | BOULDER | со | 80301 | 6019 |
| AZ | AMC403040 | AMC403038 | | 10920 W ALAMEDA AVE STE 207 | LAKEWOOD | СО | 802262680 | 201501 | 3948 MONTCLAIR LN | | BOULDER | со | 80301 | 6019 |
| ۸7 | AMC402044 | AMO402022 | REDSTONE RESOURCES | 10920 W ALAMEDA AVE | | | | | | | | | | 3013 |
| AZ | AMC403041 | AMC403038 | The second secon | STE 207 10920 W ALAMEDA AVE | LAKEWOOD | СО | 802262680 | 201501 | 3948 MONTCLAIR LN | | BOULDER | со | 80301 | 6019 |
| AZ | AMC403042 | AMC403038 | CORP | STE 207 | LAKEWOOD | СО | 802262680 | 201501 | 3948 MONTCLAIR LN | | BOULDER | со | 80301 | 6019 |
| AZ | AMC403043 | AMC403038 | | 10920 W ALAMEDA AVE STE 207 | LAKEWOOD | СО | 802262680 | 201501 | 3948 MONTCLAIR LN | | BOULDER | со | 80301 | 6019 |
| | | | REDSTONE RESOURCES | 10920 W ALAMEDA AVE | | | | **** | | 1 | DOLDEN | | 20301 | 0013 |
| AZ | AMC403044 | AMC403038 | | STE 207 10920 W ALAMEDA AVE | LAKEWOOD | СО | 802262680 | 201501 | 3948 MONTCLAIR LN | - | BOULDER | СО | 80301 | 6019 |
| AZ | AMC403045 | AMC403038 | CORP | STE 207 | LAKEWOOD | со | 802262680 | 201501 | 3948 MONTCLAIR LN | | BOULDER | со | 80301 | 6019 |
| AZ | AMC403046 | AMC403038 | | 10920 W ALAMEDA AVE STE 207 | LAKEWOOD | СО | 802262680 | 201501 | 3948 MONTCLAIR LN | | BOULDER | со | 90201 | 6010 |
| | | | REDSTONE RESOURCES | 10920 W ALAMEDA AVE | | | | | | | | | 80301 | 6019 |
| AZ | AMC403047 | AMC403038 | | STE 207 10920 W ALAMEDA AVE | LAKEWOOD | СО | 802262680 | 201501 | 3948 MONTCLAIR LN | | BOULDER | co | 80301 | 6019 |
| AZ | AMC403048 | AMC403038 | CORP | STE 207 | LAKEWOOD | со | 802262680 | 201501 | 3948 MONTCLAIR LN | | BOULDER | СО | 80301 | 6019 |
| | | | REDSTONE RESOURCES | 10920 W ALAMEDA AVE | | 1 | | | | | | | | - |

. .

| _ | | | REDSTONE RESOURCES | 10920 W ALAMEDA AVE | | | | | | T | | | |
|---|---------------|---------------|----------------------------|--------------------------------|-----------|------|-----------|--------|----------------------|----------|----|-------|------|
| Z | AMC403050 | AMC403038 | CORP REDSTONE RESOURCES | STE 207 | LAKEWOOD | CO | 802262680 | 201501 | 3948 MONTCLAIR LN | BOULDER | со | 80301 | 6019 |
| Z | AMC403051 | AMC403038 | CORP | 10920 W ALAMEDA AVE STE 207 | LAKEWOOD | СО | 802262680 | 201501 | 3948 MONTCLAIR LN | BOULDER | со | 80301 | 6010 |
| Z | AMC403052 | AMC402020 | REDSTONE RESOURCES | 10920 W ALAMEDA AVE | | | | - | 23 IO MONTEDANCEN | DOOLDER | | 80301 | 6019 |
| ~ | AIVIC403052 | AMC403038 | CORP REDSTONE RESOURCES | STE 207 10920 W ALAMEDA AVE | LAKEWOOD | СО | 802262680 | 201501 | 3948 MONTCLAIR LN | BOULDER | СО | 80301 | 6019 |
| Z | AMC403053 | AMC403038 | CORP | STE 207 | LAKEWOOD | СО | 802262680 | 201501 | 3948 MONTCLAIR LN | BOULDER | со | 80301 | 6019 |
| Z | AMC403054 | AMC403038 | REDSTONE RESOURCES CORP | 10920 W ALAMEDA AVE STE 207 | LAKEWOOD | СО | 802262680 | 201501 | 2040 MONTGLAID IN | | | | |
| _ | | | REDSTONE RESOURCES | 10920 W ALAMEDA AVE | LAKEVVOOD | CO | 002202000 | 201501 | 3948 MONTCLAIR LN | BOULDER | со | 80301 | 6019 |
| Z | AMC403055 | AMC403038 | CORP REDSTONE RESOURCES | STE 207 10920 W ALAMEDA AVE | LAKEWOOD | CO | 802262680 | 201501 | 3948 MONTCLAIR LN | BOULDER | со | 80301 | 6019 |
| Z | AMC403056 | AMC403038 | CORP | STE 207 | LAKEWOOD | co | 802262680 | 201501 | 3948 MONTCLAIR LN | BOULDER | со | 80301 | 6019 |
| Z | AMC403057 | AMC403038 | REDSTONE RESOURCES CORP | 10920 W ALAMEDA AVE | | | | | | BOOLDER | | 80301 | 0019 |
| | AIVIC403037 | AIVIC403038 | REDSTONE RESOURCES | STE 207 10920 W ALAMEDA AVE | LAKEWOOD | CO | 802262680 | 201501 | 3948 MONTCLAIR LN | BOULDER | со | 80301 | 6019 |
| Z | AMC405085 | AMC405085 | CORP | STE 207 | LAKEWOOD | CO | 802262680 | 201501 | 3948 MONTCLAIR LN | BOULDER | со | 80301 | 6019 |
| Z | AMC405086 | AMC405085 | REDSTONE RESOURCES CORP | 10920 W ALAMEDA AVE STE 207 | LAKEWOOD | 00 | 902262690 | 201501 | 2040 1401/2011/01/1 | | | | |
| | | 7 1110 700000 | REDSTONE RESOURCES | 10920 W ALAMEDA AVE | LAKEVVOOD | СО | 802262680 | 201501 | 3948 MONTCLAIR LN | BOULDER | со | 80301 | 6019 |
| Z | AMC405087 | AMC405085 | CORP | STE 207 | LAKEWOOD | CO | 802262680 | 201501 | 3948 MONTCLAIR LN | BOULDER | со | 80301 | 6019 |
| Z | AMC405088 | AMC405085 | REDSTONE RESOURCES | 10920 W ALAMEDA AVE STE 207 | LAKEWOOD | co | 802262680 | 201501 | 3948 MONTCLAIR LN | BOLLIDED | 60 | 00204 | 5040 |
| , | ********** | | REDSTONE RESOURCES | 10920 W ALAMEDA AVE | | - 00 | 002202000 | 201301 | 3348 WONTCLAIR LIV | BOULDER | со | 80301 | 6019 |
| Z | AMC405089 | AMC405085 | CORP REDSTONE RESOURCES | STE 207 10920 W ALAMEDA AVE | LAKEWOOD | CO | 802262680 | 201501 | 3948 MONTCLAIR LN | BOULDER | со | 80301 | 6019 |
| Z | AMC405090 | AMC405085 | CORP | STE 207 | LAKEWOOD | co | 802262680 | 201501 | 3948 MONTCLAIR LN | BOULDER | со | 80301 | 6019 |
| Z | AMC405091 | AMC405085 | REDSTONE RESOURCES CORP | 10920 W ALAMEDA AVE | LAKEWOOD | 00 | 00000000 | | | | | 00301 | 0015 |
| | AWIC403031 | AIVIC403063 | REDSTONE RESOURCES | STE 207 10920 W ALAMEDA AVE | LAKEWOOD | СО | 802262680 | 201501 | 3948 MONTCLAIR LN | BOULDER | СО | 80301 | 6019 |
| Z | AMC405092 | AMC405085 | CORP | STE 207 | LAKEWOOD | СО | 802262680 | 201501 | 3948 MONTCLAIR LN | BOULDER | со | 80301 | 6019 |
| Z | AMC405093 | AMC405085 | REDSTONE RESOURCES | 10920 W ALAMEDA AVE STE 207 | LAKEWOOD | СО | 802262680 | 201501 | 2040 MONTGLAID IN | 2011122 | | | |
| | | | REDSTONE RESOURCES | 10920 W ALAMEDA AVE | LAKEWOOD | -00 | 802202080 | 201501 | 3948 MONTCLAIR LN | BOULDER | СО | 80301 | 6019 |
| 2 | AMC405094 | AMC405085 | CORP | | LAKEWOOD | CO | 802262680 | 201501 | 3948 MONTCLAIR LN | BOULDER | со | 80301 | 6019 |
| 2 | AMC405095 | AMC405085 | REDSTONE RESOURCES | 10920 W ALAMEDA AVE STE 207 | LAKEWOOD | СО | 802262680 | 201501 | 3948 MONTCLAIR LN | BOULDER | со | 90301 | 5010 |
| Z | AMO405000 | ********** | REDSTONE RESOURCES | 10920 W ALAMEDA AVE | | | 00220200 | 201501 | 3340 MONTEDAIN EN | BOOLDER | CO | 80301 | 6019 |
| - | AMC405096 | AMC405085 | CORP REDSTONE RESOURCES | STE 207 10920 W ALAMEDA AVE | LAKEWOOD | СО | 802262680 | 201501 | 3948 MONTCLAIR LN | BOULDER | со | 80301 | 6019 |
| - | AMC405097 | AMC405085 | CORP | | LAKEWOOD | СО | 802262680 | 201501 | 3948 MONTCLAIR LN | BOULDER | со | 80301 | 6019 |
| 7 | AMC405098 | AMC405085 | REDSTONE RESOURCES CORP | 10920 W ALAMEDA AVE | LAKEWOOD | 00 | 00000000 | | | | | 00501 | 0013 |
| _ | 711470-400030 | AIVIC403083 | REDSTONE RESOURCES | STE 207 10920 W ALAMEDA AVE | LAKEWOOD | CO | 802262680 | 201501 | 3948 MONTCLAIR LN | BOULDER | СО | 80301 | 6019 |
| | AMC405099 | AMC405085 | CORP | STE 207 | LAKEWOOD | CO | 802262680 | 201501 | 3948 MONTCLAIR LN | BOULDER | со | 80301 | 6019 |
| | AMC405100 | AMC405085 | REDSTONE RESOURCES CORP | 10920 W ALAMEDA AVE STE 207 | LAKEWOOD | СО | 802262680 | 201501 | 2049 MONTCLAID IN | 20111252 | | | |
| _ | | | REDSTONE RESOURCES | 10920 W ALAMEDA AVE | LAKETTOOD | -00 | 802202080 | 201501 | 3948 MONTCLAIR LN | BOULDER | со | 80301 | 6019 |
| _ | AMC405101 | AMC405085 | CORP REDSTONE RESOURCES | | LAKEWOOD | CO | 802262680 | 201501 | 3948 MONTCLAIR LN | BOULDER | со | 80301 | 6019 |
| | AMC405102 | AMC405085 | CORP | 10920 W ALAMEDA AVE STE 207 | LAKEWOOD | co | 802262680 | 201501 | 3948 MONTCLAIR LN | BOULDER | со | 00201 | 5010 |
| | AMC405102 | AMO405005 | REDSTONE RESOURCES | 10920 W ALAMEDA AVE | | | | | 3348 WIGHT CEARN EIV | BOOLDER | | 80301 | 6019 |
| | AMC405103 | AMC405085 | CORP REDSTONE RESOURCES | STE 207 10920 W ALAMEDA AVE | LAKEWOOD | CO | 802262680 | 201501 | 3948 MONTCLAIR LN | BOULDER | со | 80301 | 6019 |
| | AMC410998 | AMC410998 | CORP | STE 207 | LAKEWOOD | СО | 802262680 | 201501 | 3948 MONTCLAIR LN | BOULDER | со | 80301 | 6019 |
| | AMC410999 | AMC410998 | REDSTONE RESOURCES CORP | 10920 W ALAMEDA AVE | AVENIOCE | | | | | | | | - |
| | | טפפטו דטווייי | REDSTONE RESOURCES | STE 207 10920 W ALAMEDA AVE | LAKEWOOD | CO | 802262680 | 201501 | 3948 MONTCLAIR LN | BOULDER | со | 80301 | 6019 |
| | AMC411000 | AMC410998 | CORP | STE 207 | LAKEWOOD | СО | 802262680 | 201501 | 3948 MONTCLAIR LN | BOULDER | со | 80301 | 6019 |
| | AMC411001 | AMC410998 | REDSTONE RESOURCES CORP | 10920 W ALAMEDA AVE STE 207 | AKEWOOD | СО | 802262680 | 201501 | 3948 MONITCLAID IN | 00111050 | cc | 00000 | |
| | | | REDSTONE RESOURCES | 10920 W ALAMEDA AVE | | - 00 | 532202000 | 201301 | 3948 MONTCLAIR LN | BOULDER | со | 80301 | 6019 |
| | AMC411002 | AMC410998 | CORP | STE 207 | AKEWOOD | СО | 802262680 | 201501 | 3948 MONTCLAIR LN | BOULDER | со | 80301 | 6019 |

| | | | REDSTONE RESOURCES | 10920 W ALAMEDA AVE | | | | | | | | · · · · · · · · · · · · · · · · · · · | -: |
|----------|-----------|-----------|----------------------|------------------------|---------------|-----|-------------|---------|-----------------------|--------------------|-------|---------------------------------------|------|
| ΑZ | AMC411003 | AMC410998 | CORP | STE 207 | LAKEWOOD | co | 802262680 | 201501 | 3948 MONTCLAIR LN | BOULDER | со | 80301 | 6019 |
| | | | | - | += | | JULIEUE | 1202001 | 55-10 INDIVICEAN EN | FOUNTAIN | - 100 | 00301 | 9019 |
| ΑZ | AMC395229 | AMC395229 | ROETKEN CLINT | 10918 W MIAMI AVE | TOLLESON | AZ | 853539462 | 201409 | 16644 E LAST TRAIL DR | | AZ | 85268 | 6636 |
| | 1 | 1 | | 1,00,10,11,111,111,111 | 102220011 | | 000000702 | 201403 | 10044 E EAST TRAIL DR | FOUNTAIN | AZ. | 00200 | 0000 |
| ΑZ | AMC395230 | AMC395229 | ROETKEN CLINT | 10918 W MIAMI AVE | TOLLESON | ΑZ | 853539462 | 201400 | 16644 E LAST TRAIL DR | | 4.7 | oroco | ccac |
| | 1 | 1 | | 10010171117117171 | TOLLLOON | | 000000402 | 201403 | 10044 E LAST TRAIL DA | | AZ | 85268 | 6636 |
| ΑZ | AMC395454 | AMC395454 | ROETKEN CLINT | 10918 W MIAMI AVE | TOLLESON | ΑZ | 853539462 | 201400 | 16644 E LAST TRAIL DR | FOUNTAIN | 4.7 | BEOCO | ccac |
| AZ | AMC412427 | AMC412420 | RUSSELL JORDAN | PO BOX 1264 | KAMAS | UT | 840361264 | | | | AŽ | 85268 | 6636 |
| AZ | AMC420462 | AMC420457 | RUSSELL JORDAN | PO BOX 1264 | KAMAS | UT | 4 | | 1680 W 3000 S | HEBER CITY | UT | 84032 | 3631 |
| ΑZ | AMC389723 | AMC389711 | SABEL BRENT | 11561 JAMAICA ST | 4 | | 840361264 | | 1680 W 3000 S | HEBER CITY | UT | 84032 | 3631 |
| AZ | AMC412182 | AMC412179 | SABEL BRENT | | HENDERSON | CO | 806407688 | | 209 WINNIPEG ST | LOCHBUIE | co | 80603 | 9767 |
| AZ | AMC413776 | AMC413772 | SANDOVAL ERIKA | 11561 JAMAICA ST | HENDERSON | CO | 806407688 | | 209 WINNIPEG ST | LOCHBUIE | CO | 80603 | 9767 |
| ΑZ | AMC350141 | AMC350128 | | 5525 BALZAR AVE | LAS VEGAS | NV | 891083101 | | 6312 MOLINO ST | LAS VEGAS | NV | 89108 | 3909 |
| AZ | AMC430232 | AMC430232 | SANSOM JAMES | 50668 W VAL VISTA RD | MARICOPA | AZ | 851395110 | | 10544 W KELSO DR | SUN CITY | AZ | 85351 | 4856 |
| AZ | AMC402225 | | SCHODER TIMOTHY | 92-834 WAINOHIA ST | KAPOLEI | HI | 967071222 | | 437 OAK ST | COLUSA | CA | 95932 | 2631 |
| AZ AZ | AMC429625 | AMC402225 | SCHUSTER ROBERT | 265 E LIBERTY LN | GILBERT | AZ. | 852964083 | | 1522 W CHILTON AVE | GILBERT | AZ | 85233 | 4604 |
| AZ AZ | | AMC429625 | SHIEW JAMES A | PO BOX 1913 | QUARTZSITE | AZ | 853461913 | | PO BOX 3134 | BUENA VIST | A CO | 81211 | 3134 |
| AZ AZ | AMC337791 | AMC337791 | SHORT STEVE | 14641 N 90TH LN | PEORIA | AZ | 853813542 | | 2225 N 83RD CIR | MESA | AZ | 85207 | 2198 |
| | AMC399153 | AMC399153 | SHORT STEVE | 14641 N 90TH LN | PEORIA | AZ | 853813542 | | 2225 N 83RD CIR | MESA | AZ | 85207 | 2198 |
| AZ AZ | AMC399154 | AMC399153 | SHORT STEVE | 14641 N 90TH LN | PEORIA | AZ | 853813542 | | 2225 N 83RD CIR | MESA | AZ | 85207 | 2198 |
| | AMC396704 | AMC396704 | SORRELL JAMES | PO BOX 4566 | FORT SMITH | AR | 729144566 | 201411 | 4461 N BEAR CANYON | TUCSON | AZ | 85749 | 9649 |
| AZ | AMC396705 | AMC396704 | SORRELL JAMES | PO BOX 4566 | FORT SMITH | AR | 729144566 | 201411 | 4461 N BEAR CANYON | TUCSON | AZ | 85749 | 9649 |
| AZ | AMC396706 | AMC396704 | SORRELL JAMES | PO BOX 4566 | FORT SMITH | AR | 729144566 | 201411 | 4461 N BEAR CANYON | TUCSON | AZ | 85749 | 9649 |
| AZ | AMC396707 | AMC396704 | SORRELL JAMES | PO BOX 4566 | FORT SMITH | AR | 729144566 | 201411 | 4461 N BEAR CANYON | TUCSON | AZ | 85749 | 9649 |
| AZ | AMC396708 | AMC396704 | SORRELL JAMES | PO BOX 4566 | FORT SMITH | AR | 729144566 | | 4461 N BEAR CANYON | TUCSON | AZ | 85749 | 9649 |
| AZ | AMC396709 | AMC396704 | SORRELL JAMES | PO BOX 4566 | FORT SMITH | AR | 729144566 | | 4461 N BEAR CANYON | TUCSON | AZ | 85749 | 9649 |
| AZ. | AMC396710 | AMC396704 | SORRELL JAMES | PO BOX 4566 | FORT SMITH | AR | 729144566 | | 4461 N BEAR CANYON | TUCSON | AZ | 85749 | 9649 |
| AZ | AMC383672 | AMC383672 | SORRELL JAMES D | PO BOX 4566 | FORT SMITH | AR | 729144566 | | 4461 N BEAR CANYON | TUCSON | AZ | 85749 | 9649 |
| AZ | AMC383673 | AMC383672 | SORRELL JAMES D | PO BOX 4566 | FORT SMITH | | 729144566 | | 4461 N BEAR CANYON | TUCSON | AZ | 85749 | 9649 |
| AZ | AMC383674 | AMC383672 | SORRELL JAMES D | PO BOX 4566 | FORT SMITH | AR | 729144566 | | 4461 N BEAR CANYON | TUCSON | AZ | 85749 | 9649 |
| AZ. | AMC383675 | AMC383672 | SORRELL JAMES D | PO BOX 4566 | FORT SMITH | AR | 729144566 | | 4461 N BEAR CANYON | TUCSON | AZ | | |
| AZ | | AMC383672 | SORRELL JAMES D | PO BOX 4566 | FORT SMITH | AR | 729144566 | | 4461 N BEAR CANYON | TUCSON | AZ. | 85749 | 9649 |
| AZ | | AMC383672 | SORRELL JAMES D | PO BOX 4566 | FORT SMITH | AR | 729144566 | | 4461 N BEAR CANYON | | | 85749 | 9649 |
| | | AMC383672 | SORRELL JAMES D | PO BOX 4566 | FORT SMITH | AR | 729144566 | | 4461 N BEAR CANYON | TUCSON | AZ | 85749 | 9649 |
| AZ | | AMC383672 | SORRELL JAMES D | PO BOX 4566 | FORT SMITH | AR | 729144566 | | | TUCSON | AZ | 85749 | 9649 |
| AZ | | AMC383672 | SORRELL JAMES D | PO BOX 4566 | FORT SMITH | AR | 729144566 | | 4461 N BEAR CANYON | TUCSON | AZ | 85749 | 9649 |
| AZ | | AMC383672 | SORRELL JAMES D | PO BOX 4566 | FORT SMITH | AR | | | 4461 N BEAR CANYON | TUCSON | AZ | 85749 | 9649 |
| AZ | | AMC383672 | SORRELL JAMES D | PO BOX 4566 | | | 729144566 | | 4461 N BEAR CANYON | TUCSON | AZ. | 85749 | 9649 |
| ۸Z | | AMC383672 | SORRELL JAMES D | | FORT SMITH | AR | 729144566 | | 4461 N BEAR CANYON | TUCSON | AZ | 85749 | 9649 |
| | | AMC425532 | | PO BOX 4566 | FORT SMITH | AR | 729144566 | | 4461 N BEAR CANYON | TUCSON | AZ | 85749 | 9649 |
| | | AMC355488 | STEPHENS JAYSON | 10360 W ATLANTIS WAY | | | 853537644 | | 25119 N 51ST DR | PHOENIX | AZ | 85083 | 4436 |
| | | | STIFF JOY | | COTTAGE GROVE | | 974242215 | | 3530 E GAME FARM RD | SPC 15 SPRINGFIELD | | 97477 | 6004 |
| | | AMC355488 | STIFF KEITH | | COTTAGE GROVE | | 974242215 | | 3530 E GAME FARM RD | SPC 15 SPRINGFIELD | | 97477 | 6004 |
| | | AMC406412 | TINNEY CHRISTOPHER M | 6019 W MAUNA LOA LN | | | 853063839 | | 6324 W MERCER LN | GLENDALE | AZ | 85304 | 3646 |
| | | AMC424414 | TOBEY STEVEN | 4072 E WESTCHESTER | | | 852497303 | | 1695 E DANIELLA DR | SAN TAN VALLE | Y AZ | 85140 | 4087 |
| | | AMC414001 | VAMPATELLA BIAGIO R | | INVERNESS | | 344531198 | | 3893 W GRANITE DR | MEADVIEW | AZ | 86444 | 1843 |
| | | AMC430519 | VANATTI DUANE A | | KALAMAZOO | | 490098899 | | PO BOX 1867 | QUARTZSITE | AZ | 85346 | 1867 |
| | | AMC430519 | VANATTI DUANE A | | KALAMAZOO | | 490098899 | | PO BOX 1867 | QUARTZSITE | | 85346 | 1867 |
| | | AMC430519 | VANATTI DUANE A | | KALAMAZOO | | 490098899 2 | | PO BOX 1867 | QUARTZSITE | AZ | 85346 | 1867 |
| | | AMC430519 | VANATTI DUANE A | | KALAMAZOO | | 490098899 2 | | PO BOX 1867 | QUARTZSITE | AZ | 85346 | 1867 |
| | | | VANATTI DUANE A | | Kalamazoo | | 490098899 2 | | PO BOX 1867 | QUARTZSITE | | 85346 | 1867 |
| | | AMC355446 | VERDONE GINO M | | SCOTTSDALE . | | 852592424 2 | | 9917 N 108TH ST | SCOTTSDALE | | 85259 | 4837 |
| | | | VERDONE GINO M | | SCOTTSDALE | | 852592424 2 | | 9917 N 108TH ST | SCOTTSDALE | | 85259 | 4837 |
| | | | VERDONE GINO M | 10582 E WINDROSE DR | | | 852592424 2 | | 9917 N 108TH ST | SCOTTSDALE | | 85259 | 4837 |
| | | | VIARS ART | | SHORELINE | WA | 981556949 2 | 201503 | 10301 214TH AVE E | TRLR 48 BONNEY LAK | | 98391 | 4208 |
| | | | WILLIAMS GWEN | 200 BROKEN ARROW | SEDONA | AZ | 863518743 2 | 201501 | 4620 E MINERAL RD | PHOENIX | AZ | 85044 | 1125 |
| | | | WILLIAMS GWEN | 200 BROKEN ARROW | SEDONA | | 863518743 2 | | 4620 E MINERAL RD | PHOENIX | AZ | 85044 | 1125 |
| | | | WILLIAMS GWEN | | SEDONA | | 863518743 2 | | 4620 E MINERAL RD | PHOENIX | AZ | 85044 | 1125 |
| | | AMC429007 | WILLIAMS GWEN | | SEDONA | | 863518743 | | 4620 E MINERAL RD | PHOENIX | AZ | 85044 | 1125 |
| | | | WILLIAMS GWEN | | SEDONA | | 863518743 2 | | 4620 E MINERAL RD | PHOENIX | AZ | 85044 | 1125 |
| | | | | | SEDONA | | 863518743 2 | | 4620 E MINERAL RD | PHOENIX | AZ | 85044 | 1125 |
| Z , | AMC429013 | | WILLIAMS GWEN | | SEDONA | | 863518743 2 | | 4620 E MINERAL RD | PHOENIX | AZ | | |
| Z | AMC429014 | | | | | | 863518743 2 | | 4620 E MINERAL RD | | | 85044 | 1125 |
| | | | | | SEDONA | | 863518743 2 | | | PHOENIX | AZ | 85044 | 1125 |
| | | | | | SAFFORD | | 855462128 2 | | 4620 E MINERAL RD | PHOENIX | AZ | 85044 | 1125 |
| | | | | THEOTOTAVE | טרויו טרט | 'AL | 000402128 2 | UIDUI | 28 N TERRACE RD | CHANDLER | AZ | 85226 | 4823 |

| AZ | AMC402383 | AMC402382 | WILLIS BOBBIE LOU | 1112 S 1ST AVE | SAFFORD | AZ | 855462128 201501 | 28 N TERRACE RD | CHANDLER | 147 | 05000 | 1000 |
|------|-----------|-----------|-------------------|------------------|------------|----|------------------|-----------------------|--|-----|-------|------|
| AZ | AMC402384 | AMC402382 | WILLIS BOBBIE LOU | 1112 S 1ST AVE | SAFFORD | AZ | 855462128 201501 | 28 N TERRACE RD | + | AZ | 85226 | 4823 |
| AZ | AMC402385 | AMC402382 | WILLIS BOBBIE LOU | 1112 S 1ST AVE | SAFFORD | AZ | | | CHANDLER | AZ | 85226 | 4823 |
| AZ | AMC402386 | AMC402382 | WILLIS BOBBIE LOU | 1112 S 1ST AVE | | | 855462128 201501 | 28 N TERRACE RD | CHANDLER | AZ | 85226 | 4823 |
| AZ | AMC402387 | AMC402382 | WILLIS BOBBIE LOU | | SAFFORD | | 855462128 201501 | 28 N TERRACE RD | CHANDLER | AZ | 85226 | 4823 |
| AZ | AMC402388 | | • | 1112 S 1ST AVE | SAFFORD | AZ | 855462128 201501 | 28 N TERRACE RD | CHANDLER | AZ | 85226 | 4823 |
| | | AMC402382 | WILLIS BOBBIE LOU | 1112 S 1ST AVE | SAFFORD | AZ | 855462128 201501 | 28 N TERRACE RD | CHANDLER | AZ | 85226 | 4823 |
| AZ | AMC402389 | AMC402382 | WILLIS BOBBIE LOU | 1112 S 1ST AVE | SAFFORD | AZ | 855462128 201501 | 28 N TERRACE RD | CHANDLER | AZ | 85226 | 4823 |
| AZ | AMC402390 | AMC402382 | WILLIS BOBBIE LOU | 1112 S 1ST AVE | SAFFORD | AZ | 855462128 201501 | 28 N TERRACE RD | CHANDLER | AZ | 85226 | 4823 |
| AZ - | AMC332291 | AMC332291 | WINTER BRIAN | 13610 CUNNING LN | LAKESIDE | CA | 920404406 201411 | 14811 OLDE HIGHWAY 80 | EL CAJON | + | - | - |
| AZ | AMC417687 | AMC417687 | ZAPEL TODD OWEN | PO BOX 2598 | QUARTZSITE | AZ | 853462598 201311 | - | THE PARTY OF THE P | CA | 92021 | 2808 |
| | | _ | | 1 C BCX 2000 | QUARTESTIL | AZ | 853402598 201311 | PO BOX 37 | QUARTZSITE | AZ | 85346 | 0037 |

NOTICE!!

These documents have been scanned!

Do not place un-scanned documents beneath this notice!

Do not remove this notice from this file!

GPO Jacket No. 560-102 Print Order 61540 Rise Business Services, LLC Job=AZ15 6/24/2019



Box Number= AZ15127



Claim Begin-End: AMC427887-AMC427887

3 Transfers



NO DOCUMENTS FOUND

NO DOCUMENTS FOUND NO DOCUMENTS FOUND

NOTICE!!

These documents have been scanned!

Do not place un-scanned documents beneath this notice!

Do not remove this notice from this file!

GPO Jacket No. 560-102 Print Order 61540 Rise Business Services, LLC Job=AZ15 6/24/2019



Box Number= AZ15127



Claim Begin-End: AMC427887-AMC427887

4 Annual Filings



| 193 184 A | MC GCAU CACH CANA L 853D neck here is thi one: 530 | urn Document to: Lefus way you culy is is a change of address. 864-/20/ TTagirlegma/. | Carl | | | |
|--------------------------------------|--|--|--|----------------------|--|-------------------------|
| | | | | | | |
| A. 1107 | WII OF PERF | ORMANCE OF ANNUAL W | ORK | | | |
| 2. I (Nar | me) LAURI | ounty of MOJAVE. 4 George Per 19321 E CACT | TUS WAY | BLM Date Stamp | PHOENIX, ARIZON | RECEIVE BLH AZ STATE |
| eighteen U.S.C. 1 correct a 4. Owner | years of age, 001 pertaining according to the r's name and a | being duly sworn, der and that all of the facts set for to the filing of false, fictitious best of my knowledge, informaddress (If not shown in Items acquainted with the mining of said claim(s). Said contiguous | pose and say that I am orth in this affidavit, subject or fraudulent statemer mation and belief. | nts with the Un | United States isions and per ited States, an | e true and |
| | | (optional) Mining District; | group or oranno, n | sted on this do | ocument, are s | ituated in the |
| | ANAC | _ (Marriary Marring District, _ | MOJAL | Cou | nty, Arizona. | |
| Line No. | AMC NUMBER | CLAIM/SITE NAME | COUNTY RECORDER DATA (If available) | TVVF | RNG | SEC |
| 2 | 427887 | LMN PROSPECTORS | | 301 | 1 17W | 34 |
| | | | | | | |
| 3 | | | | | | |
| 5 | | | | | | |
| 6 | 7 | | X. | | | |
| | | | DEC | 2 1 2018 | Form: MC Revised July Page 1 | 2014 |

| | BLM Date Stamp | RECEIVED |
|--|---|--|
| 7 | | |
| 8 | | |
| 9 | | |
| 10 | | |
| 6. That between the dates starting at 12 o'clock noon September 1, 20 18 at least \$ 360 dol upon said claim(s) or upon one or more of a contiguous a contiguous group of claims for the benefit of all, not 7. That the following persons were employed to perfor Laura Perra George 8. That the work and improvements performed were: Jakoba | m the work and improvements des | escribed herein: |
| SUBSCRIBED AND SWORN TO before me, a Notary By: Kasandra Jimenez | Public, this <u>IS+h</u> day of _ | December 20 18 |
| Notary Public Kasendra Jumenon | STILL | KASANDRA JIMENEZ |
| My Commission Expires September 30, 20 | 22 | Notary Public - State of Arizona MARICOPA COUNTY Commission # 550869 Expires September 30, 2022 |
| Bureau of Land Management Arizona State Office www.blm.gov/az | No. of Claims: / S Check No.: 2/64 Init. Receipt No.: 4334 242 For BLM Use Only | x \$10 = 15 - |

Form: MCF108 Revised July 2014 Page 2 of 2 19324 E CACTUS WAY BBC AZ 85324

PHOENIX AZ 852

Thankarlaina Glandarlaina Fermanan

17 DEC 2016 FM 51

BeM Aryon a state affect IN. Central Sue South 800 Phoenix Az 85004 PHOENIX. ARIZONA

esco484427 co41

Form 3830-2 (Outober 2013)

UNITED STATES DEPARTMENT OF THE INTERIOR BUREAU OF LAND MANAGEMENT

MAINTENANCE FEE WAIVER CERTIFICATION

AM

FORM APPROVED
OMB NO. 1004-0114
Expires: October 31, 2016

SEE INSTRUCTIONS ON PAGE 2

| ١. | This s | mall | miner | war | ver i | s filed fo | r the | assessment | year | beginn | ing or | Septe | mber 1 | ,2018 | and | ending o | n September | 1, | 01 | 1 |
|----|--------|------|-------|-----|-------|------------|-------|------------|------|--------|--------|-------|--------|-------|-----|----------|-------------|----|----|---|
| | | | | | | | | | | | | | | | | | | | | |

2 The undersigned and all related parties owned ten or fewer mining claims, mill, or tunnel sites located and maintained on Federal lands in the United States of America on September 1.2618

The undersigned have performed the assessment work required by law for each mining claim listed prior to filing this waiver and understand that by filing this form, the undersigned must file an affidavit of assessment work with the Bureau of Land Management (BLM) by the December 30th following the filing of this waiver.

4. The undersigned understand that if the assessment work obligation has not yet come due under 30 U.S.C. 28 (for those claims in their first assessment year only), a notice of intent to hold reciting this condition must be recorded by the December 30th following the filing of this waiver.

5. The undersigned understand that mill and tunnel sites may also be listed on this waiver and be waived from payment of the maintenance fee, and that a notice of intent to hold for these sites is required to be filed with the BLM by the December 30th following the filing of this waiver.

 The undersigned understand and acknowledge that pursuant to 43 U.S.C. 1212 and 18 U.S.C. 1001, the filing or recording of a false, fictitious, or fraudulent document with the BLM may result in a fine of up to \$250,000, a prison term not to exceed five years, or both.

7 The mining claims, mill or tunnel sites for which this waiver from payment of the maintenance fees is requested are:

| CLAIM OR SITE NAME | BLM REC | ORDATION SERIA | LNUMBER |
|---|---------------|-----------------|---------------------|
| LMP PROSPECTORS | Ama. | 427887 | (913) |
| 2. | 11110 | VI OU | |
| 3. | | | |
| 1. | | - | ZD CZ |
| 5. | | _ | 2 |
| 5. | | | > |
| 7. | | × | 70 |
| 3. | | D E | |
| | | ARIZON | im . |
| | | 2 w | 100 (100) 100 (100) |
| The owner(s) (claimants) of the above mining claims and sites are: | | 2 2 6 | |
| (Owner's Name - Please Print) 120 EWHT MORE DR POTTH MORE TO Mailing Address) Michael A. Kelley (Owner's Name - Please Print) | Redson (City) | (State) | 8644) (Zip Code) |
| (Owner's Mailing Address) | (City) | (State) | (Zip Code) |
| (Owner's Name - Please Print) | (Owne | er's Signature) | |
| (Owner's Mailing Address) | (City) | (State) | (Zip Code) |
| (Owner's Name - Please Print) | (Own | er's Signature) | |
| (Owner's Mailing Address) | (City) | (State) | (Zip Code) |
| (Continued on page 2) | | | |

Michael A Kelley

28100 N. Pierce Ferry Rd

Meadview, AZ 86444

In reply to 3800 (9310) PB

AMC427887 L.M.D. Prospectors

I Michael A Kelley Authorized and am aware that I am listed as a locator on the location notice for AMC427887, I have a bona fide interest in these claims independently, for my own self-interest and in good faith I certify that these claims are in no way being located for the benefit of a company, corporation or another individual in order to gain additional acreage they are not entitled to in accordance with the law.

Michael A Kelley

BLM AZ STATE OFFICE

| | TYPE/TITLE: HINthorization Letter | | DATE OF DOCUMENT: <u>\(\textit{B} \cdot 2 \textit{9} \cdot / \textit{8} \)</u> |
|---|---|----------------------|--|
| | NUMBER OF PAGES: A | ADDITIONAL SIGNERS: | |
| | (OTHER THAN THOSE NAMED IN THE NOTARIAL CERTIFICATE.) | | |
| | NOTARIAL ACKNOWLEDGEMENT | | EDITH A. NEEDHAM Notary Public - State of Artzone |
| | STATE OF ARIZONA) COUNTY OF MOHAVE) | | MONAME COUNTY My Commission Expires June 16, 2022 |
| | On this 29 day of August | | fore me personally appeared whose identity was proven to me based on satisfactory |
| | evidence to he the person who he excha claims to he | and asknowledged the | the areha signal than here () and a satisfactory |
| C | evidence to be the person who he or she claims to be, | and acknowledged tha | at he or she signed the above/attached document. |

VINCENT PPushinaitis
120 E Whitmore DR POTTY
MEAdview AZ 86444

Mreply to 2800 (9310) PB AMC 427887 L.M.D. Prospectors

I VINCENT P PUShinaitis Authorized and am AWARD THAT I AM listed AS A LOCATOR OF The Location notice for AMC 427881. I have a bonatide interest in these CLAIMS and I LOCATED The CLAIMS independently, for my own Self-interest and in 9000 Faith. I certify that These Chaims are in no way being Located for the order of a Company, Corporation, or A Nother individual in to in accordance with the LAW.

Vincent Plus Ginortis 8/27/18
Vincent Plus Divoitis

BLM ARECEIVED OFFICE DIN SEP - 4 P 3: 02
PHOENIX, ARIZONA



Acknowledgment by Individual

| State of State of | |
|--|---|
| County of | |
| pernsylvania wyomine | |
| On this 27 day of HUGUST 20 17. before me, Hr | versla IIIII |
| the undersigned Notary Public, personally appeared | Name of Notary Public |
| Vincent P Poshinaits | |
| Name of Signer(s) | |
| O Proved to me on the oath of | |
| O Personally known to me | |
| Proved to me on the basis of satisfactory evidence AZ OL Exp 04 | 1 |
| to be the second of | 10119093 |
| to be the person(s) whose name(s) is/are subscribed to the within instrument, and acknowled WITNESS my hand and official seal. | (Description of ID) |
| WITNESS my hand and official seal. | ged that he/she/they executed it. |
| My Continusion Expires March 04, 2019 | Optional: A thumbprint is only needed if state statutes |
| For Paul, D | require a thumbprint. |
| For Bank Purposes Only | Right Thumbprint of Signer |
| Description of Attached Document Type or Title of Document | Top of thumb here |
| I have a land to the land to t | |
| Document Date Number of Pages Waiver | |
| 8127/18 Number of Pages Waiver | |
| Signer(s) Other Than Named Above | |
| The state of the s | |
| | PHC PHC |
| | |
| | ARE ARE |
| 111 1 1 11 11 11 11 11 11 11 11 11 11 1 | |
| | 71 - 75 |

Meadview RV Park & Cozy Cabins
28100 Novierce Ferry Rec

BLM AZ STATE OF STATE

with the same

CERTIFIED MAIL®







1000

85004

U.S. POSTAGE PAID FCM LETTER KINGMAN, AZ 86401 AUG 31, 18 AMOUNT

\$6.91 R2305E123300-17

BUTEAU OF LAND MAIN MOUNT AZ STATE OFFICE ONE N. CEATHAL AVE, SUITU 800 PAX, AZ 85004 - 4427

esco4-442700

Form 3830-2 (January 2017)

DEPARTMENT OF THE INTERIOR BUREAU OF LAND MANAGEMENT

MAINTENANCE FEE WAIVER CERTIFICATION

42188

FORM APPROVED OMB NO. 1004-0114 Expires: January 31, 2020

SEE INSTRUCTIONS ON PAGE 2

2019 This small miner waiver is filed for the assessment year beginning on September 1, 2018 and ending on September 1,

The undersigned and all related parties owned ten or fewer mining claims, mill, or tunnel sites located and maintained on Federal lands in the United States of America on September 1, 2018

The undersigned have performed the assessment work required by law for each mining claim listed prior to filing this waiver and understand that by filing this form, the undersigned must file an affidavit of assessment work with the Bureau of Land Management (BLM) by the December 30th following the filing of this waiver.

The undersigned understand that if the assessment work obligation has not yet come due under 30 U.S.C. 28 (for those claims in their first assessment year only), a notice of intent to hold reciting this condition must be recorded by the December 30th following the filing of this waiver.

The undersigned understand that mill and tunnel sites may also be listed on this waiver and be waived from payment of the maintenance fee, and that a notice of intent to hold for these sites is required to be filed with the BLM by the December 30th following the filing of this waiver.


The undersigned understand and acknowledge that pursuant to 43 U.S.C. 1212 and 18 U.S.C. 1001, the filing or recording of a false, fictitious, or fraudulent document with the BLM may result in a fine of up to \$250,000, a prison term not to exceed five years, or both.

| CLAIM OR SITE NAME | BLM RI | ECORDATION SER | IAL NUMBER_ |
|--|----------|--------------------|-------------|
| · IMD Prospectors | Ama | 427887 | (913 |
| | | | |
| | | | 5 3 |
| | | PH 2 | 3 |
| | | [1] Sin- | S.A. |
| | | = 5 | SO |
| | | • | |
| • | | ARIZ O | .00 |
|). | | S 5 | 4 |
| 0. | | > U | R |
| The owner(s) (claimants) of the above mining claims and sites are: | 7// | | |
| | 7000 | | |
| (Owner's Name - Please Print) | The same | | |
| (Owner's Name - Please Print) | (Ov | vner's Signature) | |
| 19321 & Cactus way Black | ongon, | Cely of | 85301 |
| (Owner's Mailing Address) (0 | City9 | / (State) | (Zip Code) |
| Dominick Pezza Combi | 20 L | | |
| (Owner's Name - Please Print) | 1/6 | vner's Signature) | |
| 6600 Coastal Breeze CT Las V | legas | WV | 89108 |
| | (City) | (State) | (Zip Code) |
| | | | |
| (Owner's Name - Please Print) | (0) | vner's Signature) | |
| (owner s rease r ring) | (0) | viiei's Signature) | |
| (Owner's Mailing Address) (| (City) | (State) | (Zip Code) |
| | | AZ-483- | -ACZ47 |
| | E | | 1 2 20!8 |
| (Owner's Name - Please Print) | (Ov | vner's Signature) | |
| - PATER | 3EA | | |
| | (City) | (State) | |
| (Continued on page 2) 4 - ((aimants | VIII () | ices with (| NVR #563 |
| | 850 | | |

| (Owner's Name - Please Print) | | | |
|-------------------------------|--------|------------------|------------|
| , | (Ow | ner's Signature) | |
| (Owner's Mailing Address) | (City) | (State) | (Zip Code |
| (Owner's Name - Please Print) | (Own | ner's Signature) | |
| (Owner's Mailing Address) | (City) | (State) | (Zip Code) |
| (Owner's Name - Please Print) | (Own | er's Signature) | |
| (Owner's Mailing Address) | (City) | (State) | (Zip Code) |
| | | er's Signature) | |
| (Owner's Name - Please Print) | (Own | G , | |

INSTRUCTIONS

- 1. This certification is made under the provisions of 43 U.S.C. § 1744 and 30 U.S.C. §28-28k and the regulations thereunder (43 CFR Part 3830).
- 2. The claimant(s) must fill in the dates in paragraph 1 for the beginning and ending of the assessment year for which this waiver is sought.
- 3. The claimant(s) must fill in the date in paragraph 2 for the beginning of the assessment year for which this waiver is sought.
- 4. All claim and site names and BLM serial numbers must be listed for the mining claims, mill sites, and tunnel sites for which the waiver is sought.
- 5. All owners of the mining claims, mill sites, and tunnel sites and their addresses must be given.
- 6. This waiver form must be signed by all the claimants or their designated agent, in original form. If an agent is designated, a notarized designation of agent, signed by all of the claimants with proper address given, must be submitted with this waiver.
- 7. This form must be filed no later than September 1st for the upcoming assessment year in the BLM State Office where the mining claims or sites are recorded, or the waiver cannot be granted by the BLM. (Example: To obtain a waiver for the assessment year 2012, which begins on September 1, 2011, you must qualify for and file for a waiver no later than September 1, 2011, in the proper BLM State Office.)
- 8. For all mining claims which require assessment work, you must record an affidavit of labor on or before the December 30th immediately following the filing of this waiver. For all other mining claims or sites waived, you must record a notice of intent to hold on or before the December 30th immediately following the filing of this waiver.
- Mill and tunnel sites may also be listed on this waiver and be waived from payment of the maintenance fee. A notice of intent to hold for these sites is required to be filed by the December 30th following the filing of this waiver.



Che North
Central Ave

Sureau of and Management Phoenix. ARIZONA

Sureau of Month Central dul Sureau

Sureau

Sureau

And Management Phoenix. ARIZONA

Sureau

Sureau

And Management Phoenix. ARIZONA

Sureau

Sureau

And Month Central dul

Sureau

Sureau

Sureau

And Month Central dul

Sureau

Sureau

And Month Central dul

Sureau

Sureau

And Month Central dul

Sureau

And Month Central dul

Sureau

Sureau

And Month Central dul

And Month Central du

. would uphiews for

DEPARTMENT OF THE INTERIOR BUREAU OF LAND MANAGEMENT MINING CLAIMS

Ac 247 Missing Sigs

Run Date/Time: 9/13/2018 9:13 AM

(LIVE) Serial Register Page

Total Acres

Serial Number

Page 1 Of 2

Case Type384201: PLACER CLAIM Claim Name: L.M.D. PROSPECTORS

01 10-21-1976;090STAT0090;43USC1744

80.000

AMC427887

Commodity:

Case Disposition: ACTIVE

Required Maintenance Fee:

620.00

Lead File Number

AMC427887

Name & Address

PO BOX 774 MEADVIEW AZ 86444-0774 C

PUSHINAITIS VINCE FGS KELLEY MICHAEL A

28100 N PIERCE FERRY RD

MEADVIEW AZ 86444-0774 MEADVIEW AZ 86444-1813 LAS VEGAS NV 89108-4353 BLACK CANYON CITY AZ 85324CLAIMANT CLAIMANT CLAIMANT CLAIMANT

Interest Relationship

PEZZA DOMINICK
PEZZA LAURA GEORGE

6600 COASTAL BREEZE CT 19321 E CACTUS WAY

8754

District

County / State

14 0300N 0170W 034

Rng Sec

Mer Twp

Quadrant SW

KINGMAN FIELD OFFICE

MOHAVE

ΑZ

| Act Date | Code | Action Text | Action Remarks | Receipt Number |
|------------|------|---------------------------------|-----------------------|----------------|
| 04/10/2014 | 403 | LOCATION DATE | | , |
| 04/16/2014 | 395 | RECORDATION NOTICE RECD | 1 | 3011879 |
| 08/16/2018 | 483 | SMALL MINER CERT FILED | 2019 | |
| 07/31/2017 | 483 | SMALL MINER CERT FILED | 2018 | |
| 12/18/2017 | 480 | EVID OF ASSMT FILED | 2017 | 4046024 |
| 12/01/2017 | 480 | EVID OF ASSMT FILED | 2017 | 4034068 |
| 08/25/2016 | 483 | SMALL MINER CERT FILED | 2017 | |
| 12/19/2016 | 480 | EVID OF ASSMT FILED | 2016 | 3725588 |
| 08/31/2015 | 483 | SMALL MINER CERT FILED | 2016 | |
| 08/28/2015 | 480 | EVID OF ASSMT FILED | 2015 | 3381591 |
| 07/14/2014 | 483 | SMALL MINER CERT FILED | 2015 | |
| 04/16/2014 | 685 | ADDL MAINTENANCE FEE | 2014;\$420 | 3011879 |
| 04/16/2014 | 484 | LOCATION YEAR / MAINTENANCE FEE | | 3011879 |
| 11/19/2014 | 480 | EVID OF ASSMT FILED | 2014 | 3171932 |
| 12/18/2017 | 170 | ADDRESS CHANGE FILED | PEZZA LAURA GEORGE | |
| 12/01/2017 | 398 | DOC RETURNED UNRECORDED | \$10;480 | 4033658 |
| 07/31/2017 | 170 | ADDRESS CHANGE FILED | PEZZA LAURA GEORGE | |
| 02/21/2017 | 379 | REFUND AUTHORIZED | \$10;OVERPAYMENT POL | 3725588 |
| 08/31/2015 | 113 | ADDITIONAL INFO RECEIVED | STATEMENTS DP & LGP | |
| 08/28/2015 | 113 | ADDITIONAL INFO RECEIVED | STATEMENTS VP & MAK | |
| 07/27/2015 | 393 | DECISION/NOTICE ISSUED | ASSOC PLACER INFO REQ | |
| 07/27/2015 | 669 | LAND STATUS CHECKED | | |
| 04/16/2014 | 501 | ACCT ADV IN LEAD FILE | AMC427887; | |
| Line Nr | | Remarks | | |

0001

FOUR BONA FIDE STATEMENTS RECEIVED TIMELY.

GOES W/ WVR #563 (BS)

DEPARTMENT OF THE INTERIOR BUREAU OF LAND MANAGEMENT MINING CLAIMS (LIVE) Serial Register Page

Run Date/Time: 9/13/2018 9:13 AM

Page 2 Of 2

| 1. State of Arizona, County of Mojace ss: BLM | |
|--|---------------------------|
| 1. State of Arizona, County of MOJAUC SS: BIM | 2 |
| CO. DLM | |
| 2. I (Name) Laura George 3. Reside at (Address) 19370 EINDIAN HICCS DE | 2 |
| 3. Reside at (Address) 19370 EINDIAN HICCS DK | A - |
| 2 o 7 | VF |
| 1. State of Arizona, County of MOJAUE ss: 2. I (Name) Cama George 3. Reside at (Address) 19370 EINDIAN HICCS DE City Black CANY ON CITY County YAVAPI | |
| State AZ Zip 85324 being duly sworn, depose and say that I am a citizen of the United States, reighteen years of age, and that all of the facts set forth in this affidavit, subject to the provisions and penal U.S.C. 1001 pertaining to the filing of false, fictitious, or fraudulent statements with the United States, are correct according to the best of my knowledge, information and belief. 4. Owner's name and address (If not shown in Items 1-3 above). | Ition of 10 |
| | |
| 5. That I am personally acquainted with the mining claim(s). The work and improvements were made by an expense of the owner(s) of said claim(s). Said contiguous group of claims, listed on this document, are situed to the country of the owner (s) of said claim(s). Said contiguous group of claims, listed on this document, are situed as a contiguous group of claims, listed on this document, are situed as a contiguous group of claims, listed on this document, are situed as a contiguous group of claims, listed on this document, are situed as a contiguous group of claims, listed on this document, are situed as a contiguous group of claims, listed on this document, are situed as a contiguous group of claims, listed on this document, are situed as a contiguous group of claims, listed on this document, are situed as a contiguous group of claims, listed on this document, are situed as a contiguous group of claims, listed on this document, are situed as a contiguous group of claims, listed on this document, are situed as a contiguous group of claims, listed on this document, are situed as a contiguous group of claims, listed on this document, are situed as a contiguous group of claims, listed on this document, are situed as a contiguous group of claims, listed on this document, and a contiguous group of claims group | nd at the uated in the |
| Line NUMBER CLAIM/SITE NAME COUNTY RECORDER DATA (If available) | SEC |
| | SEC |
| Tall IV - Dr. Propries Andre Ph. Call Co. | 34 |
| 1100 427887 Lmn Prospectors 36N 36N 36N 2001. | |
| 1 96188 LMD PROSPECTORS 30N 30N | |
| Thus 96188 Camp VROSPECTORS 39N 300 39N 30N | |
| 1 San Same and Area of the same and the same | |

Page 1 of 2

DEC 2 7. 2017

Form: MCF108 Revised July 2014

| | | | | BLM Date Stamp | | PHOENIX, ARIZON | | |
|-----------|-----------------------------|---|----------------|----------------------|-----------|----------------------------|---|---|
| 7 | | | | | | 7 6 |) R | |
| 8 | 2 - 1 | | _ | | | | | |
| 9 | | | | | | | | |
| 10 | | | | | | | | |
| | La | ersons were employed to perform LUN Pega Longe , Do mprovements performed were: | mixick | Pego Koles, | pick | up, | Yeash | |
| 9. Dated: | 12-6-17 | Signature: | H | | | | | |
| SUBSCR | IBED AND S | SWORN TO before me, a Notary | Public, this _ | Wth | _day of _ | ec. | 20 17 | |
| Notary Pu | ablic | hely gle | | | | Notary I Mari My Com | eigh Houck Public - Arizo copa County Imission Expi Iy 10, 2020 | 9 |
| Bureau o | of Land Man State Office | agement | No. of Cla | :: :.: <i>404</i> | x ! Init. | \$10 = | ll | - |

Form: MCF108 Revised July 2014 Page 2 of 2 Run Date: 12/27/17

DEPARTMENT OF THE INTERIOR BUREAU OF LAND MANAGEMENT

MINING CLAIMS

MC Customer Information - With Serial No. and Claim Name **ACTIVE CLAIMS**

Page 1 of 1

Admin State:

AZ

Geo State:

AZ

PEZZA LAURA GEORGE

19320 E INDIAN HILLS DR

BLACK CANYON CITY, AZ 85324-8715

PREVIOUS

CUSTOMER ID: 2362534

Run Time: 11:11 AM

Serial No.

Claim Name/Number

Lead Serial No.

Disposition

AMC427887

L.M.D. PROSPECTORS

AMC427887

ACTIVE

Number of ACTIVE cases: 1

19321 ECACTUS WAY
BLACK CANYON CITY
AZ 85324



BLM ONE NORTH CENTRAL AUC SUITE 800 PhOMMIX AZ 85004-4427

85004-442700

PHOENIX, ARIZONA

United States Department of the Interior Bureau of Land Management

Receipt

DIV OF LANDS, MINRLS & ENERGY ONE N CENTRAL AVE PHOENIX, AZ 85004 -4427

No:

4046024

Phone: 602-417-9200

Transaction #: 4157390

Date of Transaction: 12/19/2017

L/

CUSTOMER:

LAURA GEORGE PEZZA 19321 E CACTUS WAY

BLACK CANYON CITY, AZ 85324-8754 US

| LINE # | QTY | DESCRIPTION | REMARKS | UNIT PRICE | TOTAL |
|-----------|------|---|---------|---------------|---------|
| 1 | 1.00 | LOCATABLE MINERALS / MINING CLAIMS- NOT NEW-UNADJUD,ONE AUTH NO. ONLY / MINING CLAIM MONEY RECEIVED CASES: AMC427887/\$10.00 | | - n/a - | 10.00 |
| | | | TOTA | AL: | \$10.00 |

| | | PAYMENT INFORMATION | | |
|---|-----------|--|-------------|------------|
| 1 | AMOUNT: | 10.00 | POSTMARKED: | N/A |
| | TYPE: | CHECK | RECEIVED: | 12/18/2017 |
| | CHECK NO: | 2141 | | |
| | | PEZZA, LAURA GEORGE 19321 E CACTUS WAY BLACK CANYON CITY AZ 85324-87 | 754 US | |

| REMARKS | |
|---------|--|
| | |
| | |
| • | |

This receipt was generated by the automated BLM Collections and Billing System and is a paper representation of a portion of the official electronic record contained therein.



| 11/10 | 2N 1 10 | SHINAITIS | | | | |
|---|--|--|--|---|--|---|
| 20 <i>[-</i> 20 - | MAIT) | nore AIC | | | | |
| Meac | dview 1 | 92 86444 | | | | |
| | | is a change of address. | \ | | | |
| lephone | | · | | | | |
| mail add | dress: | * | | | | |
| | | | | | | |
| | | | | | | |
| FIDAV | IT OF PERFO | PRMANCE OF ANNUAL WO | JDK | | | |
| | Of I Like O | MULTIOL OF ANNOAL WO | A Company of the Comp | * | E S | 1 |
| State of | f Arizona, Cou | inty of McHAVE | ss: BI | M | PHOENIX, ARIZONA | 7 |
| | | NT PUSHINATI | Da | ite | ₹ C |) |
| | | 120 EWHITMO | , 50 | amp | <u>></u> | - |
| reside | at (Address) | INCE MITTING | RE DIN HOTE | | ₽ T |) 🖺 |
| | | | | | | - 7 |
| | | | | | milion. | . , |
| ate <u>AZ</u> phteen y S.C. 10 prect ac | Zip <u>S64</u> years of age, a 01 pertaining coording to the | County Modern depend that all of the facts set for to the filing of false, fictitious best of my knowledge, information of the facts of | pose and say that I am a cit orth in this affidavit, subject to, or fraudulent statements of mation and belief. | to the provisio | ited States, | more the |
| ate <u>AZ</u> phteen y S.C. 10 rrect ac Owner's | Zip <u>S 6 4</u> years of age, a 01 pertaining seconding to the s name and a | 144 being duly sworn, depand that all of the facts set for the filing of false, fictitious | pose and say that I am a citorth in this affidavit, subject is, or fraudulent statements with mation and belief. s 1-3 above). | with the United | ited States, ns and pena I States, are | more the structure are true are |
| ate <u>AZ</u> phteen y S.C. 10 rrect ac Owner's | Zip <u>S 6 4</u> years of age, a 01 pertaining seconding to the s name and a | being duly sworn, depend that all of the facts set for the filing of false, fictitious best of my knowledge, inforddress (If not shown in Items | cose and say that I am a citorth in this affidavit, subject is, or fraudulent statements vimation and belief. s 1-3 above). claim(s). The work and importance of claims, lister | with the United | ited States, ns and pena I States, are | more the structure are true are |
| ate <u>AZ</u> phteen y S.C. 10 rrect ac Owner's | Zip <u>S 6 4</u> years of age, a 01 pertaining seconding to the s name and a | being duly sworn, depend that all of the facts set for to the filing of false, fictitious best of my knowledge, inforddress (If not shown in Items acquainted with the mining of of said claim(s). Said continuous | cose and say that I am a citorth in this affidavit, subject is, or fraudulent statements vimation and belief. s 1-3 above). claim(s). The work and importance of claims, lister | with the United | ited States, ns and pena I States, are se made by a ment, are si | more the latties of true and at the trusted |
| ate Azghteen y S.C. 10 rrect ac Owner's | Zip <u>S64</u> years of age, a 01 pertaining beording to the s name and a am personally of the owner(s | being duly sworn, depand that all of the facts set for to the filing of false, fictitious best of my knowledge, inforddress (If not shown in Items acquainted with the mining of of said claim(s). Said continuous (optional) Mining District; | cose and say that I am a citorth in this affidavit, subject is, or fraudulent statements with mation and belief. Is 1-3 above). Islaim(s). The work and implements of claims, lister country RECORDER | rovements wer | ited States, ns and penal States, are made by a ment, are si | more the latties of true and at the trusted |
| That I appense of | Zip S64 years of age, a 01 pertaining coording to the s name and a memory memor | being duly sworn, depend that all of the facts set for to the filing of false, fictitious best of my knowledge, inforddress (If not shown in Items acquainted with the mining of of said claim(s). Said continuous (optional) Mining District; | cose and say that I am a citorth in this affidavit, subject is, or fraudulent statements with mation and belief. Is 1-3 above). Islaim(s). The work and implements of claims, lister country RECORDER | rovements wer d on this docu County | ited States, ns and penal States, are made by a ment, are si | more the latties of a true are |
| That I appense of | Zip S64 years of age, a 01 pertaining coording to the s name and a memory memor | being duly sworn, depend that all of the facts set for to the filing of false, fictitious best of my knowledge, inforddress (If not shown in Items acquainted with the mining of of said claim(s). Said continuous (optional) Mining District; CLAIM/SITE NAME | cose and say that I am a citorth in this affidavit, subject is, or fraudulent statements with mation and belief. Is 1-3 above). Islaim(s). The work and implements of claims, lister country RECORDER | rovements wer d on this docu County | ited States, ns and penal States, are made by a ment, are si | more the latties of a true are |
| That I appense of | Zip S64 years of age, a 01 pertaining coording to the s name and a memory memor | being duly sworn, depend that all of the facts set for to the filing of false, fictitious best of my knowledge, inforddress (If not shown in Items acquainted with the mining of of said claim(s). Said continuous (optional) Mining District; CLAIM/SITE NAME | cose and say that I am a citorth in this affidavit, subject is, or fraudulent statements with mation and belief. Is 1-3 above). Islaim(s). The work and implements of claims, lister country RECORDER | rovements wer d on this docu County | ited States, ns and penal States, are made by a ment, are si | more the latties of a true are |
| That I appense of | Zip S64 years of age, a 01 pertaining coording to the s name and a memory memor | being duly sworn, depend that all of the facts set for to the filing of false, fictitious best of my knowledge, inforddress (If not shown in Items acquainted with the mining of of said claim(s). Said continuous (optional) Mining District; CLAIM/SITE NAME | cose and say that I am a citorth in this affidavit, subject is, or fraudulent statements with mation and belief. Is 1-3 above). Islaim(s). The work and implements of claims, lister country RECORDER | rovements wer d on this docu County | ited States, ns and penal States, are made by a ment, are si | more the latties of a true are |

DEC 14 2017

Form: MCF108 Revised July 2014 Page 1 of 2

| | | | | BLM Date Stamp | | PHOENIX, ARIZ | 2011 DEC -1 P | 3.971.8 ZV M18. | |
|---------------|---|--|----------------------------------|----------------------------------|------------|--|----------------------|-----------------|-----|
| | | | | | | 7.07 | #: | ΩF.F. | |
| 7 | | | | | | | | (Fig. 1) | 1 |
| 8 | | | | | | | | | 1 |
| 9 | | | | | | | | | 1 |
| 10 | | | | a e equal te district | | | | | 1 |
| VIA | JCENT | persons were employed to persons were employed to performed were improvements performed were No Les Reph | * Ricki | | pt vg C | R19- "LA1 | s/ls m | mark | CRS |
| 9. Date | ed: //-22 | 2/ Signature: Zineo | NA Trus | Pico | étej | N (n 4 | | | |
| 3y: | CRIBED AND V (CO) Public mmission Expl | ayler Kung | tary Public, this | 20 | Moha | ayla Rer Notary F Ive Cour nm. Expi | Public nty, Arizo | ona | _ ' |
| Arizon | u of Land Mar na State Office im.gov/az | | No. of C Check N Receipt 1 | io.: | Init. | \$10 - | ALC | | |

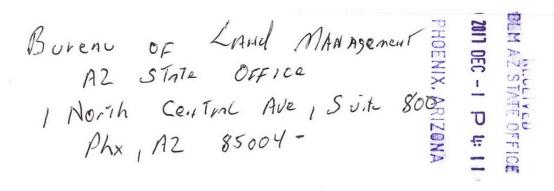
Form: MCF108 Revised July 2014 Page 2 of 2 Meadview RV Park & Cozy Cabins 28100 N. Pierce Ferry Rd. Meadview, AZ 86444





7017 0530 0001 0739 5974

RETURN RECEIPT
REQUESTED



8500484427 CO41

| mestic Return Receipt | | PS Form 3811, July 2015 PSN 7530-02-000-9053 |
|--|--|--|
| | | 4268 6650 1000 0680 5105 |
| ☐ Registered Mail™ ☐ Registered Mail Restricted ☐ Pelivery ☐ Return Receipt for ☐ Return Receipt for ☐ Merchandise | I Adult Signature I Adult Signature Restricted Delivery I Certified Mail Restricted Delivery I Collect on Delivery | 80 9628 7714 1808 7076 0696 |
| | | I HONTH : Central AN Dir 800 |
| | | Borep of Land Maing no |
| C. Date of Delivery | B. Received by (Printed Name) | Attach this card to the back of the mailpiece, or on the front if space permits. |
| fnegA □ | A. Signature X | |
| ЭЕГІЛЕНА | COMPLETE THIS SECTION ON D | SENDEB: COMPLETE THIS SECTION |
| | Addressee C. Date of Delivery literal and the proving Mail Express® Phorty Mail Express® Phorty Mail Express® Phorty Mail Express® Registered Mail Restricted Delivery Delivery Addresse of Mail Restricted Delivery Merchandise Signature Confirmation** Signature Confirmation** | Aceived by (Printed Name) C. Date of Delivery address different from item 1? If YES, enter delivery address below: C. Date of Delivery Control of Delivery Cervice Type Adult Signature Restricted Delivery Certified Mail Restricted Delivery Certified Delivery Restricted Delivery Certified Delivery Restricted Delivery Certified Delivery Restricted Delivery Certified Mail Restricted Delivery Certified Delivery Restricted Delivery Certified Mail Restricted Delivery Certified Delivery Restricted Delivery Certified Mail Restricted Mail Restricted Mail Restr |

United States Department of the Interior Bureau of Land Management

Receipt

DIV OF LANDS, MINRLS & ENERGY ONE N CENTRAL AVE PHOENIX, AZ 85004 -4427 Phone: 602-417-9200

MEADVIEW,AZ 86444-0774 US

No:

4034068

Transaction #: 4145111
Date of Transaction: 12/04/2017

CUSTOMER:

VINCENT PUSHINAITIS
PO BOX 774

| LINE # | QTY | DESCRIPTION | REMARKS | UNIT PRICE | TOTAL |
|-----------|-----|---|------------|---------------|---------|
| 1 | | LOCATABLE MINERALS / MINING CLAIMS- NOT NEW-UNADJUD,ONE AUTH NO. ONLY / MINING CLAIM MONEY RECEIVED CASES: AMC427887/\$10.00 | POL 2017/1 | - n/a - | 10.00 |
| | | | TOTA | AL: | \$10.00 |

| | PAYMENT INFORMATION | | | | | | | |
|---|---------------------|---------------------------|-------------|------------|--|--|--|--|
| 1 | AMOUNT: | 10.00 | POSTMARKED: | N/A | | | | |
| я | TYPE: | CHECK | RECEIVED: | 12/04/2017 | | | | |
| | CHECK NO: | 121 | | | | | | |
| | NAME: | PUSHINAITIS, VINCENT | | 91.11 | | | | |
| | | PO BOX 774 | | | | | | |
| | | MEADVIEW AZ 86444-0774 US | | , | | | | |

| REMARKS | |
|---------|--|
| | |

This receipt was generated by the automated BLM Collections and Billing System and is a paper representation of a portion of the official electronic record contained therein.

| When Recorded Return Doment to: Michael A. Kelly 28100 N. Fierce Felia Na Mend View, A7. 86444 | | | Amc | 427887 |
|--|---|--------------|---------------------------|---------------------------|
| Check here is this is a change of address. Telephone: 728-725-4528 E-mail address: North Land Ed @ Jah. | to, Con | | | |
| 1. State of Arizona, County of Mothers | | FT | 200 DEC | |
| 2. I (Name) Michael A Ko 3. Reside at (Address) 25/00 H | ele BLM Date Stam | <i>></i> | - 0 | CEIVED |
| City County County County County | pose and say that I am a citize orth in this affidavit, subject to s, or fraudulent statements with | on of the Un | nited States | |
| i. That I am personally acquainted with the mining oxpense of the owner(s) of said claim(s). Said contig | claim(s). The work and improve guous group of claims, listed or | n this docur | e made by ment, are si | and at the ituated in the |
| Line AMC CLAIM/SITE NAME | COUNTY RECORDER DATA (If available) | TWP | RNG | SEC |
| The Mary Part of the Part of t | | 7.41 | | |

| Line No. | AMC | CLAIM/SITE NAME | COUNTY RECORDER DATA (If available) | TWP | RNG | SEC |
|---------------------------|--|----------------------------|-------------------------------------|-----|------|-----|
| olidu o 1 -A va | D 7857 | IMB Prospector | | 30H | 1741 | 174 |
| 2 | contributes consistence of the second of | овичности поста долже стор | | | | 7 |
| 3 | | | | | | |
| 4 | | | | | | |
| 5 | | | | | | - |
| 6 | | | | | | |

398 DEC 14 2017 Form: MCF108 Revised July 2014 Page 1 of 2

| | | | | | | | 2 | | (33) |
|--|---|--|--|---|---|--|--|---|--|
| | | | | | | BLM Date Stamp | OENIX, ARIZONA | | ECEIVED |
| | T | | | - 1 | | | | | $\frac{1}{1}$ |
| 7 | | | | | · '. | | | | |
| 8 | | | | | | | | | |
| 9 | | | | | | | | | |
| 10 | | <u> </u> | | | | | | <u></u> | |
| epte | it between the comber 1, 20 mber 1, 20 said claim(s) or iguous group o | 7_ at least 9 Tupon one | or more of a | doli contiguot | lars worth o us group of | of work and imp claims for the l | rovements v cenefit of all | were done , wholly or | and performe partly outside |
| epte cont cont | mber 1, 20said claim(s) or siguous group on the following | 7_ at least support one for claims for persons w | or more of a crithe benefit of the b | doil contiguou f all, not to perfor | lars worth ous group of including them. | of work and imp claims for the i ne location work and improven | provements vocaling and series described to the control of the con | were done , wholly or bed herein | partiy outside |
| epte cont cont | mber 1, 20said claim(s) or siguous group on the following | 7_ at least support one for claims for persons w | or more of a crithe benefit of the b | doil contiguou f all, not to perfor | lars worth ous group of including them. | of work and imp claims for the i ne location work and improven | provements vocaling and series described to the control of the con | were done , wholly or bed herein | partiy outside |
| epte cont cont | mber 1, 20said claim(s) or siguous group on the following | 7_ at least support one for claims for persons w | or more of a crithe benefit of the b | doil contiguou f all, not to perfor | lars worth ous group of including them. | of work and imp claims for the i ne location work and improven | provements vocaling and series described to the control of the con | were done , wholly or bed herein | partiy outside |
| epter pon s cont . Tha | mber 1, 20 said claim(s) or diguous group o at the following | 7_ at least support one for claims for persons w | or more of a crithe benefit of the b | doil contiguou f all, not to perfor | lars worth ous group of including them. | of work and imp claims for the i ne location work and improven | provements vocaling and series described to the control of the con | were done , wholly or bed herein | partiy outside |
| Tha | mber 1, 20said claim(s) or siguous group on the following | 7 at least support one of claims for persons we have been personed. | or more of a crithe benefit of the b | doil contiguou f all, not to perfor | lars worth ous group of including them. | of work and imp claims for the i ne location work and improven | provements vocaling and series described to the control of the con | were done , wholly or bed herein | partiy outside |
| Tha | mber 1, 20 | 7 at least support one of claims for persons we have provened by the provened | or more of a crithe benefit of the b | doll contiguou f all, not to perfor d were: | lars worth cus group of including them the work | of work and important the location work and improvement of the location work and important of the location work and improvement of the location work and improv | provements vocaling and series described to the control of the con | were done , wholly or bed herein E. 11 ROW | and performed partity outside |
| epterpons continued in the continued in | mber 1, 20 | 7 at least supon one ficialms for persons we have provened by the provened supon Signatures. | or more of a crithe benefit of the b | doll contiguou f all, not to perfor d were: | lars worth cus group of including them the work | of work and important the location work and improvement of the location work and important of the location work and improvement of the location work and improv | enerts describ | were done , wholly or bed herein E. 11 ROAL Jewnlag Aman | and performed partity outside state of the s |
| epterpons control That That Date UBS | mber 1, 20 | 7 at least supon one ficialms for persons we have provened by the provened supon Signatures. | or more of a crithe benefit of the b | doll contiguou f all, not to perfor d were: | lars worth cus group of including them the work | of work and important the location work and improvement of the location work and important of the location work and improvement of the location work and improv | enerts describ | were done , wholly or bed herein E. II ROWA Arman Notas Mohave C | da Young ny Public purty, Arizona |
| epterpons control cont | mber 1, 20 | Tat least supon one ficialms for persons where persons were persons where persons were persons where persons were persons to the persons to t | or more of a crithe benefit of the b | doll contiguou f all, not to perfor d were: | lars worth cus group of including them the work | of work and important the location work and improvement of the location work and important of the location work and improvement of the location work and improv | enerts describ | were done , wholly or bed herein E. II ROWA Arman Notas Mohave C | and performe partiy outside |

Bureau of Land Management Arizona State Office

For BLM Use Only

Form: MCF108 Revised July 2014 Page 2 of 2

This form is available from the Arizona Geological Survey and may be reproduced.

United States Department of the Interior Bureau of Land Management

Receipt

DIV OF LANDS, MINRLS & ENERGY ONE N CENTRAL AVE PHOENIX, AZ 85004 -4427

No:

4033658

HOENIX, AZ 85004 -44 Phone: 602-417-9200

Transaction #: 4144692
Date of Transaction: 12/04/2017

CUSTOMER:

MICHAEL A KELLEY
PO BOX 26232
PRESCOTT VALLEY,AZ 86312-6232 US

| LINE # | QTY | DESCRIPTION | REMARKS | UNIT PRICE | TOTAL |
|-----------|------|---|------------|---------------|---------|
| 1 | 1.00 | LOCATABLE MINERALS / MINING CLAIMS- NOT NEW-UNADJUD,ONE AUTH NO. ONLY / MINING CLAIM MONEY RECEIVED CASES: AMC427887/\$10.00 | POL 2017/1 | - n/a - | 10.00 |
| | | | TOTA | \L: | \$10.00 |

| PAYMENT INFORMATION | | | | | | | | |
|---------------------|---------------|--|-------------|------------|--|--|--|--|
| 1 | AMOUNT: | 10.00 | POSTMARKED: | N/A | | | | |
| | TYPE: | CHECK | RECEIVED: | 12/04/2017 | | | | |
| | CHECK NO: 235 | | | | | | | |
| | | KELLEY, MICHAEL A PO BOX 26232 PRESCOTT VALLEY AZ 86312-6232 | US | | | | | |

| · · · · · · · · · · · · · · · · · · · | · · · · · · · · · · · · · · · · · · · | | |
|---------------------------------------|---|-----------|------|
| | | REMARKS | |
| | | TENT HOLD | |
| | | | |
| | * | | |

This receipt was generated by the automated BLM Collections and Billing System and is a paper representation of a portion of the official electronic record contained therein.

Form 3830-2 (January 2017)

ITED STATES DEPARTMENT OF THE INTERIOR BUREAU OF LAND MANAGEMENT

AMC42788

FORM APPROVED OMB NO. 1004-0114

Expires: January 31, 2020

MAINTENANCE FEE WAIVER CERTIFICATION

SEE INSTRUCTIONS ON PAGE 2

- This small miner waiver is filed for the assessment year beginning on September 1, 2017 and ending on September 1, 2018
- The undersigned and all related parties owned ten or fewer mining claims, mill, or tunnel sites located and maintained on Federal lands in the United States of America on September 1, 2017
- The undersigned have performed the assessment work required by law for each mining claim listed prior to filing this waiver and understand that by filing this form, the undersigned must file an affidavit of assessment work with the Bureau of Land Management (BLM) by the December 30th following the filing of this waiver.
- The undersigned understand that if the assessment work obligation has not yet come due under 30 U.S.C. 28 (for those claims in their first assessment year only), a notice of intent to hold reciting this condition must be recorded by the December 30th following the filing of this waiver.
- The undersigned understand that mill and tunnel sites may also be listed on this waiver and be waived from payment of the maintenance fee, and that a notice of intent to hold for these sites is required to be filed with the BLM by the December 30th following the filing of this waiver.
- The undersigned understand and acknowledge that pursuant to 43 U.S.C. 1212 and 18 U.S.C. 1001, the filing or recording of a false, fictitious, or fraudulent document with the BLM may result in a fine of up to \$250,000, a prison term not to exceed five years, or both.
- 7. The mining claims, mill or tunnel sites for which this waiver from payment of the maintenance fees is requested are:

| CLAIM OR SITE NAME | | BLM RECORDAT | ION SERI | AL NUMBER |
|--|---------------------------------------|--|----------|------------|
| 1. LMD PROSPECTORS | 1 | AMC427 | 887 | |
| 2. | | , | | |
| 3. | | | | |
| 4. | × × | | | |
| 5. | | | \$87.5 | |
| 5. | | | | |
| 7. | | The state of the s | | |
| 3. | · · · · · · · · · · · · · · · · · · · | | | |
| 9. | | | | |
| 10. | | 1 | . 12.5 | Services |
| The owner(s) (claimants) of the above mining claims and sites are: LAURA FRONSE | audes | | | |
| (Owner's Name - Please Print) | | (Owner's Signate | ure) | 2-7-/ |
| 9320 E INDIAN HILLS DR | | AWYON CITY | AZ | 85524 |
| (Owner's Mailing Address) | exted (C | ity) | (State) | (Zip Code) |
| (Owner's Mailing Address) A PO Res S (Owner's Name - Please Print) | ENTERED AUG 3 | Owner's Signatu | IIe) | <u> </u> |
| (Owner's Mailing Address) | (C | ity) $=$ | (State) | Zip Code) |
| | | AR. | D | TEO D |
| (Owner's Name - Please Print) | | (Owner's Signatu | ne) 🖸 | 7 |
| (Owner's Mailing Address) | (C | ity) | (State) | (Zip Code) |
| (Oursel's News Disease Disease | | (0) 1.2 | | |
| (Owner's Name - Please Print) | | (Owner's Signate | ıre) | |
| | | | | |

| (Owner's Name - Please Print) | (Own | ner's Signature) | |
|-------------------------------|--------|------------------|-----------|
| (Owner's Mailing Address) | (City) | (State) | (Zip Code |
| (Owner's Name - Please Print) | (Own | ner's Signature) | |
| (Owner's Mailing Address) | (City) | (State) | (Zip Code |
| (Owner's Name - Please Print) | (Own | ner's Signature) | |
| (Owner's Mailing Address) | (City) | (State) | (Zip Code |
| (Owner's Name - Please Print) | (Own | ner's Signature) | |
| (Owner's Mailing Address) | (City) | (State) | (Zip Code |

INSTRUCTIONS

- 1. This certification is made under the provisions of 43 U.S.C. § 1744 and 30 U.S.C. §28-28k and the regulations thereunder (43 CFR Part 3830).
- 2. The claimant(s) must fill in the dates in paragraph 1 for the beginning and ending of the assessment year for which this waiver is sought.
- 3. The claimant(s) must fill in the date in paragraph 2 for the beginning of the assessment year for which this waiver is sought.
- 4. All claim and site names and BLM serial numbers must be listed for the mining claims, mill sites, and tunnel sites for which the waiver is sought.
- 5. All owners of the mining claims, mill sites, and tunnel sites and their addresses must be given.
- 6. This waiver form must be signed by all the claimants or their designated agent, in original form. If an agent is designated, a notarized designation of agent, signed by all of the claimants with proper address given, must be submitted with this waiver.
- 7. This form must be filed no later than September 1st for the upcoming assessment year in the BLM State Office where the mining claims or sites are recorded, or the waiver cannot be granted by the BLM. (Example: To obtain a waiver for the assessment year 2012, which begins on September 1, 2011, you must qualify for and file for a waiver no later than September 1, 2011, in the proper BLM State Office.)
- 8. For all mining claims which require assessment work, you must record an affidavit of labor on or before the December 30th immediately following the filing of this waiver. For all other mining claims or sites waived, you must record a notice of intent to hold on or before the December 30th immediately following the filing of this waiver.
- 9. Mill and tunnel sites may also be listed on this waiver and be waived from payment of the maintenance fee. A notice of intent to hold for these sites is required to be filed by the December 30th following the filing of this waiver.

PHOENIX, ARIZONA

65:01 ∀ 18:70r L107

BLM AZ STATE OFFICE

RECEIVED

299

FOR OFFICIAL USE ONLY

Form 3830-2 (October 2013)

1. 2. 3.

DEPARTMENT OF THE INTERIOR BUREAU OF LAND MANAGEMENT

MAINTENANCE FEE WAIVER CERTIFICATION

FORM APPROVED OMB NO. 1004-0114 Expires: October 31, 2016

127887

BLM RECORDATION SERIAL NUMBER

EE 3

SEE INSTRUCTIONS ON PAGE 2

This small miner waiver is filed for the assessment year beginning on September 1, 2017 and ending on September 1, 2018

The undersigned and all related parties owned ten or fewer mining claims, mill, or tunnel sites located and maintained on Federal lands in the United States of America on September 1, 2017

The undersigned have performed the assessment work required by law for each mining claim listed prior to filing this waiver and understand that by filing this form, the undersigned must file an affidavit of assessment work with the Bureau of Land Management (BLM) by the December 30th following the filing of this waiver.

4. The undersigned understand that if the assessment work obligation has not yet come due under 30 U.S.C. 28 (for those claims in their first assessment year only), a notice of intent to hold reciting this condition must be recorded by the December 30th following the filing of this waiver.

5. The undersigned understand that mill and tunnel sites may also be listed on this waiver and be waived from payment of the maintenance fee, and that a notice of intent to hold for these sites is required to be filed with the BLM by the December 30th following the filing of this waiver.

 The undersigned understand and acknowledge that pursuant to 43 U.S.C. 1212 and 18 U.S.C. 1001, the filing or recording of a false, fictitious, or fraudulent document with the BLM may result in a fine of up to \$250,000, a prison term not to exceed five years, or both.

7. The mining claims, mill or tunnel sites for which this waiver from payment of the maintenance fees is requested are:

CLAIM OR SITE NAME

| 4. | | | - The |
|--|-----------------|-------------------|---------------------|
| 5. | | | 7 200 |
| 6. | | 2 5 | 720 |
| 7. | | × - | Sie |
| 8. | | - U | |
| 9. | | N | -11 -0 03 |
| 10. | | - OT | |
| The owner(s) (claimants) of the above mining claims and sites are: | | | |
| Owner's Name - Please Print) Z8/00 A. Pierce Formy M (Owner's Mailing Address) | Mend Ve | Signature) | 86444 (Zip Code) |
| VINCENT PRUS HINAITIS (Owner's Name - Please Print) | Vincento Rushe | ncests Signature) | |
| 130 E WHITMORE DR (PO114) V (Owner's Mailing Address) | MeADVIEW (City) | (State) | 86444 (Zip Code) |
| ENTER A | uc 2 0 2017 | | |
| ENTERED A | 106 30 2017 | | |
| (Owner's Name - Please Print) | (Owner's | Signature) | |
| (Owner's Mailing Address) | (City) | (State) | (Zip Code) |
| (Owner's Name - Please Print) | (Owner's | Signature) | |
| (Owner's Mailing Address) | (City) | (State) | (Zip Code) |
| Continued on page 2) | | | (Sep Code) |

Form 3830-2 (January 2017)

ITED STATES DEPARTMENT OF THE INTERIOR BUREAU OF LAND MANAGEMENT

298

FORM APPROVED OMB NO. 1004-0114

Expires: January 31, 2020

427887

MAINTENANCE FEE WAIVER CERTIFICATION

SEE INSTRUCTIONS ON PAGE 2

1. This small miner waiver is filed for the assessment year beginning on September 1, 2017 and ending on September 1, 2018

The undersigned and all related parties owned ten or fewer mining claims, mill, or tunnel sites located and maintained on Federal lands in the United States
of America on September 1, 2017

- 3. The undersigned have performed the assessment work required by law for each mining claim listed prior to filing this waiver and understand that by filing this form, the undersigned must file an affidavit of assessment work with the Bureau of Land Management (BLM) by the December 30th following the filing of this waiver.
- 4. The undersigned understand that if the assessment work obligation has not yet come due under 30 U.S.C. 28 (for those claims in their first assessment year only), a notice of intent to hold reciting this condition must be recorded by the December 30th following the filing of this waiver.
- 5. The undersigned understand that mill and tunnel sites may also be listed on this waiver and be waived from payment of the maintenance fee, and that a notice of intent to hold for these sites is required to be filed with the BLM by the December 30th following the filing of this waiver.
- 6. The undersigned understand and acknowledge that pursuant to 43 U.S.C. 1212 and 18 U.S.C. 1001, the filing or recording of a false, fictitious, or fraudulent document with the BLM may result in a fine of up to \$250,000, a prison term not to exceed five years, or both.

7. The mining claims, mill or tunnel sites for which this waiver from payment of the maintenance fees is requested are:


| | CLAIM OR SITE NAME | | // BLM REC | CORDATION SERIA | AL NUMBER |
|------------------|---|----------------------------------|------------|--|----------------------|
| 2110 | PROSPECTORS | V | AMP | 427883 | 2 |
| | | | ., | | |
| | | | | | > |
| | | | 4. | | 1 |
| | | | | 7 8 | |
| | | | | | > |
| | | | | 2 5 | N. P. |
| | | | | 25 | |
| | Section 1 | | | . ≥ n | 무속 |
| • | | | | | 200 |
| owner(s) (claims | unts) of the above mining claims and sites are: | | | S - 6 | |
| (/07/10 | MILLION S | | | | |
| Cogn | (Owner's Name Please Print) Com STAC | BREEZE CT | | er's Signature) | |
| 600 | COASTAL BREEZE C | - CAS V | esps | W | 89/05 (Zin Code) |
| 600 | (Owner's Name Please Print) Con STAC (Owner's Mailing Address) | - CAS V | | er's Signature) (State) | 89/05 (Zip Code) |
| 6600 | Owner's Mailing Address) | — <u>(AS 1/</u> O AUG 30 2017 | esps | W | S 9/OS (Zip Code) |
| 600 | Owner's Mailing Address) | - <u>CAS V</u> | City) | W | (Zip Code) |
| 600 (| Owner's Mailing Address) ENTEREI | O AUG 30 2017 | City) | (State) | (Zip Code) |
| 600 | (Owner's Mailing Address) ENTEREI (Owner's Name - Please Print) | O AUG 30 2017 | City) (Own | (State) | |
| CELL! | (Owner's Mailing Address) ENTEREI (Owner's Name - Please Print) | O AUG 30 2017 | (Own | (State) | |
| | (Owner's Mailing Address) ENTEREL (Owner's Name - Please Print) (Owner's Mailing Address) | O AUG 30 2017 | (Own | (State) er's Signature) (State) | |
| ex F | (Owner's Mailing Address) ENTEREL (Owner's Name - Please Print) (Owner's Mailing Address) (Owner's Name - Please Print) | D AUG 30 2017 | (Own | (State) er's Signature) (State) | |
| RECEIVED OFF | (Owner's Mailing Address) ENTEREL (Owner's Name - Please Print) (Owner's Mailing Address) (Owner's Name - Please Print) | D AUG 30 2017 | (Own | (State) (State) (State) er's Signature) | (Zip Code) |
| NA STATE | (Owner's Mailing Address) ENTEREL (Owner's Name - Please Print) (Owner's Mailing Address) (Owner's Name - Please Print) | D AUG 30 2017 | (Own | (State) (State) (State) er's Signature) | (Zip Code) |

| (Owner's Name - Please Print) | (Owner's Signature) | | | |
|-------------------------------|---------------------|------------------|------------|--|
| (Owner's Mailing Address) | (City) | (State) | (Zip Code) | |
| (Owner's Name - Please Print) | (Own | ner's Signature) | | |
| (Owner's Mailing Address) | (City) | (State) | (Zip Code) | |
| (Owner's Name - Please Print) | (Own | ner's Signature) | | |
| (Owner's Mailing Address) | (City) | (State) | (Zip Code) | |
| | | | | |
| (Owner's Name - Please Print) | (Own | ner's Signature) | | |
| (Owner's Mailing Address) | (City) | (State) | (Zip Code) | |

18 U.S.C. 1001 and 43 U.S.C. 1212 make it a crime for any person knowingly and willfully to make to any department or agency of the United States any false, fictitious or fraudulent statements or representations as to any matter within its jurisdiction.

INSTRUCTIONS

- 1. This certification is made under the provisions of 43 U.S.C. § 1744 and 30 U.S.C. §28-28k and the regulations thereunder (43 CFR Part 3830).
- 2. The claimant(s) must fill in the dates in paragraph 1 for the beginning and ending of the assessment year for which this waiver is sought.
- 3. The claimant(s) must fill in the date in paragraph 2 for the beginning of the assessment year for which this waiver is sought.
- 4. All claim and site names and BLM serial numbers must be listed for the mining claims, mill sites, and tunnel sites for which the waiver is sought.
- 5. All owners of the mining claims, mill sites, and tunnel sites and their addresses must be given.
- 6. This waiver form must be signed by all the claimants or their designated agent, in original form. If an agent is designated, a notarized designation of agent, signed by all of the claimants with proper address given, must be submitted with this waiver.
- 7. This form must be filed no later than September 1st for the upcoming assessment year in the BLM State Office where the mining claims or sites are recorded, or the waiver cannot be granted by the BLM. (Example: To obtain a waiver for the assessment year 2012, which begins on September 1, 2011, you must qualify for and file for a waiver no later than September 1, 2011, in the proper BLM State Office.)
- 8. For all mining claims which require assessment work, you must record an affidavit of labor on or before the December 30th immediately following the filing of this waiver. For all other mining claims or sites waived, you must record a notice of intent to hold on or before the December 30th immediately following the filing of this waiver.
- 9. Mill and tunnel sites may also be listed on this waiver and be waived from payment of the maintenance fee. A notice of intent to hold for these sites is required to be filed by the December 30th following the filing of this waiver.



Customer Name Update Screen

| System ID:MC | | |
|----------------------------------|---------------------------------|--|
| Name: PEZZA LAURA GEORGE | Lookup | |
| Proprietor #: 2362534 | Renumber To: | |
| Category: P-PRIVATE V | | |
| Address: 19320 E INDIAN HILLS DR | ENTERED AUG 3 0 2017 | |
| City: BLACK CANYON CITY | GB GB | |
| State: AZ Lookup | | |
| Zip: 853248715 | | |
| UNDELIVERABLE | | |
| ☐ No Annual Reminders | | |
| Email: PEZZAGIRL@GMAIL.COM | | |
| Phone: 530-864-1201 | | |
| | | |
| | | |
| Save | Save/Override DataFlux | |
| Delete | Renumber | |
| Customer details successfull | y saved for Customer Id 2362534 | |

Customer Name Update Screen

| Name: PEZZA LAURA GEORGE | Dogwood Tou | |
|--------------------------------------|------------------------|--|
| Proprietor #: 2362534 | Renumber To: | |
| Category: P-PRIVATE | | |
| Address: 3145 E FLAMINGO RD APT 1073 | PREVIOUS ADDRESS | |
| City: LAS VEGAS | | |
| State: NV Lookup | | |
| Zip: 891214355 | | |
| UNDELIVERABLE | | |
| □ No Annual Reminders | | |
| Email: PEZZAGIRL@GMAIL.COM | | |
| Phone: 530-864-1201 | | |
| | | |
| | | |
| | Save/Override DataFlux | |
| Save | Save/Override DataFlux | |

DEPARTMENT OF THE INTERIC BUREAU OF LAND MANAGEME... MINING CLAIMS

Run Date/Time: 08/30/2017 03:22 PN

(LIVE) Serial Register Page

Page 1 of 1

01 10-21-1976;090STAT0090;43USC1744 Case Type 384201: PLACER CLAIM Claim Name: L.M.D. PROSPECTORS

Commodity:

Case Disposition: ACTIVE

Required Maintenance Fee: \$620.00

Total Acres 80.000

Serial Number AMC427887 Lead File Number AMC427887

Name & Address

PUSHINAITIS VINCE PEZZA DOMINICK KELLEY MICHAEL A PEZZA LAURA GEORGE PO BOX 774

6600 COASTAL BREEZE CT 28100 N PIERCE FERRY RD 19320 E INDIAN HILLS DR Address Updated /13

MEADVIEW, AZ 86444-0774 LAS VEGAS, NV 89108-4353 MEADVIEW, AZ 86444-1813 BLACK CANYON CITY, AZ 85324-871 CLAIMANT

CLAIMANT CLATMANT CLAIMANT

Int Rel

Mer Twp Rng Sec

Ouadrant

District/Field Office

County

14 0300N 0170W 034

KINGMAN FO

MOHAVE

| Act Date | Code | Action | Action Remarks | Receipt Number |
|------------|------|-----------------------------|-----------------------|----------------|
| 04/10/2014 | 403 | LOCATION DATE | | |
| 04/16/2014 | 395 | RECORDATION NOTICE RECD | 1 | 3011879 |
| 07/31/2017 | 483 | SMALL MINER CERT FILED | 2018 | |
| 08/25/2016 | 483 | SMALL MINER CERT FILED | 2017 | |
| 12/19/2016 | 480 | EVID OF ASSMT FILED | 2016 | 3725588 |
| 08/31/2015 | 483 | SMALL MINER CERT FILED | 2016 | |
| 08/28/2015 | 480 | EVID OF ASSMT FILED | 2015 | 3381591 |
| 07/14/2014 | 483 | SMALL MINER CERT FILED | 2015 | |
| 04/16/2014 | 484 | LOCATION YEAR / MAINTENANCE | 2014;\$140 | 3011879 |
| 11/19/2014 | 480 | EVID OF ASSMT FILED | 2014 | 3171932 |
| | | | | |
| 07/31/2017 | 170 | ADDRESS CHANGE FILED | PEZZA LAURA GEORGE | |
| 02/21/2017 | 379 | REFUND AUTHORIZED | \$10; OVERPAYMENT POL | 3725588 |
| 08/31/2015 | 113 | ADDITIONAL INFO RECEIVED | STATEMENTS DP & LGP | |
| 08/28/2015 | 113 | ADDITIONAL INFO RECEIVED | STATEMENTS VP & MAK | |
| 07/27/2015 | 393 | DECISION/NOTICE ISSUED | ASSOC PLACER INFO REQ | |
| 07/27/2015 | 669 | LAND STATUS CHECKED | | |
| 04/16/2014 | 501 | ACCT ADV IN LEAD FILE | AMC427887; | |
| 04/16/2014 | 685 | ADDL MAINTENANCE FEE | 2014;\$420 | 3011879 |
| | | | | |

Line Nr Remarks

0001 FOUR BONA FIDE STATEMENTS RECEIVED TIMELY.

EDEPARTMENT OF THE INTERIC BUREAU OF LAND MANAGEMEN **MINING CLAIMS**

Run Date/Time: 08/30/2017 02:47 PN

(LIVE) Serial Register Page

Page 1 of 1

01 10-21-1976;090STAT0090;43USC1744 Case Type 384201: PLACER CLAIM Claim Name: L.M.D. PROSPECTORS

Commodity:

Case Disposition: ACTIVE

14 0300N 0170W 034

Required Maintenance Fee: \$620.00

Total Acres 80.000

MOHAVE

Serial Number AMC427887 **Lead File Number** AMC427887

| Name & Address | | PREVIOUS Address | Int Rel |
|--------------------|-----------------------------|--------------------------|----------|
| PEZZA DOMINICK | 6600 COASTAL BREEZE CT | LAS VEGAS, NV 89108-4353 | CLAIMANT |
| PEZZA LAURA GEORGE | 3145 E FLAMINGO RD APT 1073 | LAS VEGAS, NV 89121-4355 | CLAIMANT |
| KELLEY MICHAEL A | 28100 N PIERCE FERRY RD | MEADVIEW, AZ 86444-1813 | CLAIMANT |
| PUSHINAITIS VINCE | PO BOX 774 | MEADVIEW, AZ 86444-0774 | CLAIMANT |
| Mer Two Rng Sec | Ouadrant District | /Field Office | Country |

KINGMAN FO

| Act Date | Code | Action | Action Remarks | Receipt Number |
|------------|------|-----------------------------|-----------------------|----------------|
| 04/10/2014 | 403 | LOCATION DATE | | |
| 04/16/2014 | 395 | RECORDATION NOTICE RECD | 1 | 3011879 |
| 08/25/2016 | 483 | SMALL MINER CERT FILED | 2017 | |
| 12/19/2016 | 480 | EVID OF ASSMT FILED | 2016 | 3725588 |
| 08/31/2015 | 483 | SMALL MINER CERT FILED | 2016 | |
| 08/28/2015 | 480 | EVID OF ASSMT FILED | 2015 | 3381591 |
| 07/14/2014 | 483 | SMALL MINER CERT FILED | 2015 | |
| 04/16/2014 | 484 | LOCATION YEAR / MAINTENANCE | 2014;\$140 | 3011879 |
| 11/19/2014 | 480 | EVID OF ASSMT FILED | 2014 | 3171932 |
| 02/21/2017 | 379 | REFUND AUTHORIZED | \$10;OVERPAYMENT POL | 3725588 |
| 08/31/2015 | 113 | ADDITIONAL INFO RECEIVED | STATEMENTS DP & LGP | |
| 08/28/2015 | 113 | ADDITIONAL INFO RECEIVED | STATEMENTS VP & MAK | |
| 07/27/2015 | 393 | DECISION/NOTICE ISSUED | ASSOC PLACER INFO REQ | |
| 07/27/2015 | 669 | LAND STATUS CHECKED | , | |
| 04/16/2014 | 501 | ACCT ADV IN LEAD FILE | AMC427887; | |
| 04/16/2014 | 685 | ADDL MAINTENANCE FEE | 2014;\$420 | 3011879 |
| | | | | |

Line Nr Remarks

0001

FOUR BONA FIDE STATEMENTS RECEIVED TIMELY.

UNITED STATES DEPARTMENT OF THE INTERIOR BUREAU OF LAND MANAGEMENT

MC NATIONWIDE CLAIMANT LISTING August 30, 2017

| | AZ | National |
|---|---------|----------|
| Cust | CLAIMAN | Total |
| KELLEY MICHAEL A 28100 N PIERCE FERRY RD MEADVIEW, AZ 86444-1813 | 1 | 1 |
| PEZZA DOMINICK 6600 COASTAL BREEZE CT LAS VEGAS, NV 89108-4353 | 1 | 1 |
| PEZZA LAURA GEORGE 3145 E FLAMINGO RD APT 1073 LAS VEGAS, NV 89121-4355 | 1 | 1 |
| PUSHINAITIS VINCE PO BOX 774 MEADVIEW, AZ 86444-0774 | 1 | 1 |

| | 281 Mea 1 Che | ne: | Pier Ce ferry Ad 22 86 444 is is a change of address. Onth LAUR EOQY | /1/1400 · CON | | 7 | 2/88 |
|----|---------------------|--|--|---|---------------|----------------|------------|
| | | | FORMANCE OF ANNUAL V | | | 77 77 | |
| 1. | State | of Arizona, Co | ounty of <u>Moltave</u> | s s: Bi | LM | THUENTY VEILON | |
| 2. | I (Nan | ne) ////c | had A. Kell | St | anp | <u> </u> | HAT THE |
| 3. | Resid | e at (Address) | 28/00 N. Pres | ce Parry Ald | | | <u></u> |
| _ | N | 2. 10.00 | | 0.16 | 1 | 170 W | CHO - |
| | | | County N | epose and say that I am a cit | | | |
| 5. | Owner That I | ccording to the state of the owner(s | e best of my knowledge, infl address (If not shown in Iten | ns 1-3 above) claim(s). The work and impretiguous group of claims, listed | overnents wer | d States, ar | e true and |
| | Line No. | AMC NUMBER | CLAIM/SITE NAME | COUNTY RECORDER DATA (If available) | TWP | RNG | SEC |
| | Lidy" | 427887 | I MD Prospectors | | 30 N | 17W | 216 |
| | 24.35 | | The state of the s | | | 1 10 | 341 |
| | 2 | original designs of the second of the second or the second | 1 | | | 1 10 | 34 |
| | 3 | and the second second | | | | 1.70 | 3.4 |
| | | and the second second | | | | 1 10 | 3.9 |
| | 3 | and the second second | | | | 1 10 | 3.9 |

When Recorded Return Document to:

Form: MCF108 Revised July 2014 Page 1 of 2

DEC 2 1 2016 RAM

| | BLM Date Stam | | 201 DEC 19 | |
|---|----------------------------|---------------|---|--------------|
| | L. | AR1Z0 | 70 mg | |
| 7 | | ¥07 | الله الله الله الله الله الله الله الله | |
| 8 | | | o · | |
| 9 | | | | |
| 10 | | | | |
| contiguous group of claims for the benefit of all, | not including the location | II WUIK. | | *** |
| That the following persons were employed to persons. | erform the work and imp | rovements de | scribed herein | E |
| That the following persons were employed to persons were employed to person the following person the following persons were employed to person the following person the | re: Pick of MANILE | rovernents de | scribed herein | E |
| That the following persons were employed to person were employed to person the length of the length | re: Pick of MANILE | rovements de | scribed herein | E |
| That the following persons were employed to persons were employed to person the less than the work and improvements performed we have a larger than the work and improvements performed we have a larger than the work and improvements performed we have a larger than the work and improvements performed we have a larger than the larger t | re: Pick of MANILE | rovernents de | acribed herein | 20_H |
| That between the dates starting at 12 o'clock not eptember 1, 20 /6 at least \$ /00 /6 pon said claim(s) or upon one or more of a contiguous group of claims for the benefit of all, and the following persons were employed to person the work and improvements performed we have a contiguous group of claims for the benefit of all, and the work and improvements performed we have a contiguous group of claims for the benefit of all, and the work and improvements performed we have a contiguous group of claims for the benefit of all, and the work and improvements performed we have a contiguous group of claims for the benefit of all, and the work and improvements performed we have a contiguous group of claims for the benefit of all, and the work and improvements performed we have a contiguous group of claims for the benefit of all, and the work and improvements performed we have a contiguous group of claims for the benefit of all, and the work and improvements performed we have a contiguous group of claims for the benefit of all, and the work and improvements performed we have a contiguous group of claims for the benefit of all, and the work and improvements performed we have a contiguous group of claims for the benefit of all, and the work and improvements performed we have a contiguous group of claims for the benefit of all, and the work and improvements performed we have a contiguous group of claims for the benefit of all, and the work and improvements performed we have a contiguous group of claims for the benefit of all, and the work and improvements group of claims for the benefit of all, and the work and improvements group of claims for the benefit of all, and the work and | re: Pick of MANILE | rovernents de | EDITH A Notary Publi MOHA My Com | = -,11 ol |

Form: MCF108 Revised July 2014 Page 2 of 2

| .When Recorded Return Document to: | | | | |
|---|--|--|---|---------------------------------------|
| Check here is this is a change of address. Telephone: E-mail address: | | | | |
| AFFIDAVIT OF PERFORMANCE OF ANNUAL W | ORK | | | |
| 1. State of Arizona, County of MoHAVE | SS: | BLM | ; | <u> </u> |
| 2.1 (Name) VINCENT PUSHINATTI | 4 | Date | | - 3in |
| 3. Reside at (Address) <u>/2c ミ W パイアの</u> | | Stamp | DIL DEC 19 P | RECE! |
| City Mendview County Ma | Have | | ARI | 33 |
| State AZzip ScHHH being duly sworn, de eighteen years of age, and that all of the facts set for U.S.C. 1001 pertaining to the filing of false, fictitious correct according to the best of my knowledge, information of the shown in Items 4. Owner's name and address (If not shown in Items | pose and say that I am a orth in this affidavit, subje s, or fraudulent statemen | a citizen of the Unite to the provision of the Unite | nited States, ons and pen d States, are | more than alties of 18 true and |
| 5. That I am personally acquainted with the mining of expense of the owner(s) of said claim(s). Said contig | claim(s). The work and ir guous group of claims, li | sted on this docu | re made by iment, are si | and at the |
| Line AMC CLAIM/SITE NAME NO. | COUNTY RECORDER DATA (If available) | TWP | RNG | SEC |
| 1 112/887 LDM PROSPECTOR | | 30N | 17W | 34 |
| 2 LMO | | | | |
| 3 | | | | |
| 4 | | | | |
| 5 | | | | |
| 6 | | | | |

Form: MCF108 Revised July 2014 Page 1 of 2

| | | | BLM Date Stamp | | 2016 DEC 1 | BLA OFFICE |
|-----------------------------------|--|---|---|--|--|---|
| 7 | | | | | ARIZDHA | |
| 8 | | | | | A HE | () () () () () () () () () () |
| 9 | | | | | .0 | |
| 10 | | | | | | |
| upon sa a contig 7. That t | id claim(s) or uous group of the following p | lates starting at 12 o'clock noon at least \$ <u>/CC CC</u> dol upon one or more of a contiguor claims for the benefit of all, not persons were employed to perform the complete of | us group of claims for the being including the location work | rovements we enefit of all, w ents described | re done and holly or par | d performed tly outside of |
| 9. Dated | 12-1420 | 16 Signature: Dincen | Duskinget | | | |
| SUBSCE | RIBED AND S | WORN TO before me, a Notary | 1 | day of <u>Deco</u> w | Thomas R Carring Notary Public ohave County, Art | pion |
| My Comr | nission Expire | s Hach | 28, 2020 | MyC | omm. Expires 3- | 28-2020 |
| Bureau o Arizona s www.blm. | of Land Mana State Office gov/az | gement | No. of Claims:/ Check No.: 2778 Receipt No.: For BLM Use Only | Init | = <u>/</u> 0 , (| <u>00</u> |

Form: MCF108 Revised July 2014 Page 2 of 2 Meadview RV Park & Cozy Cabins 28100 N. Pierce Ferry Rd. Meadview, AZ 86444 PHOENIX AZ 852 17 DEC '16 PM 6 L





BUTERU OF LAND MAN ASEMIT PHOENIX AND DEC 19 P 3: 39

1 N. Central Ave Socie 800EMIX. ARIZONA

Phx, AZ 85004 - 4427

65004-442700

United States Department of the Interior Bureau of Land Management

Receipt

DIV OF LANDS, MINRLS & ENERGY ONE N CENTRAL AVE PHOENIX, AZ 85004 -4427 Phone: 602-417-9200

No:

3725588

Transaction #: 3830705

Date of Transaction: 12/20/2016

CUSTOMER:

MICHAEL A KELLEY

28100 N PIERCE FERRY RD MEADVIEW,AZ 86444-1813 US

| LINE # | QTY | DESCRIPTION | REMARKS | UNIT PRICE | TOTAL |
|-----------|------|-------------|-----------------|---------------|---------|
| 1 | 1.00 | | POL (2) 2016 | - n/a - | 20.00 |
| | | | TOTA | AL: | \$20.00 |

| | | PAYMENT INFORMATION | | |
|---|-----------|-----------------------------|-------------|------------|
| 1 | AMOUNT: | 20.00 | POSTMARKED: | N/A |
| | TYPE: | CHECK | RECEIVED: | 12/27/2016 |
| | CHECK NO: | 2778 | | |
| | NAME: | KELLEY, MICHAEL A | | |
| | ' | PO BOX 26232 | | |
| | | PRESCOTT VALLEY AZ 86312 US | | |

| · · · · · · · · · · · · · · · · · · · | |
|---|--|
| REMARKS | |
| | |
| | |

This receipt was generated by the automated BLM Collections and Billing System and is a paper representation of a portion of the official electronic record contained therein.

2/13/2017 Refund of \$10 authorized in CBB. Entered in LR2000 2/21/2017. Page

Form 3830-2 (October 2013)

UNITED STATES DEPARTMENT OF THE INTERIOR BUREAU OF LAND MANAGEMENT





FORM APPROVED OMB NO. 1004-0114 Expires: October 31, 2016

MAINTENANCE FEE WAIVER CERTIFICATION

SEE INSTRUCTIONS ON PAGE 2

- This small miner waiver is filed for the assessment year beginning on September 1, 2016 and ending on September 1, 2017.

 The undersigned and all related parties owned ten or fewer mining claims, mill, or tunnel sites located and maintained on Federal lands in the United States of America on September 1,2016.
- 3. The undersigned have performed the assessment work required by law for each mining claim listed prior to filing this waiver and understand that by filing this form, the undersigned must file an affidavit of assessment work with the Bureau of Land Management (BLM) by the December 30th following the filing of this waiver.
- The undersigned understand that if the assessment work obligation has not yet come due under 30 U.S.C. 28 (for those claims in their first assessment year only), a notice of intent to hold reciting this condition must be recorded by the December 30th following the filing of this waiver.
- The undersigned understand that mill and tunnel sites may also be listed on this waiver and be waived from payment of the maintenance fee, and that a notice of intent to hold for these sites is required to be filed with the BLM by the December 30th following the filing of this waiver.
- 6. The undersigned understand and acknowledge that pursuant to 43 U.S.C. 1212 and 18 U.S.C. 1001, the filing or recording of a false, fictitious, or fraudulent

| CLAIM OR SITE NAME | BLM RECORD | DATION SERIAL | NUMBER |
|---|-------------------------|---|-----------------------------------|
| 1. LMD PROSPECTORS | AMC 4278 | | TOMBER / |
| 2. | Aug 1210 | • / | |
| 3. | | | |
| 4. | | | |
| 5. | | W-445-100-0-1-100-1-100-1-100-1-100-1-100-1-100-1-100-1-100-1-100-1-100-1-100-1-100-1-100-1-100-1-100-1-100-1 | |
| 6. | | | |
| 7. | | | |
| 8. | | | |
| 9. | | | |
| 10. | | | |
| The owner(s) (claimants) of the above mining claims and sites are: Laura Georg Pezza (Owner's Name - Please Print) 5/802 Hwy 60-85 (Owner's Mailing Address) Dominick Pezza (Owner's Name - Please Print) (Shoo Coastal Breeze CT (Owner's Mailing Address) | City) AS VECAS (City) | AZ (State) | 85398 (Zip Code) (Zip Code) |
| Owner's Name - Please Print) VINJOHd | (Owner's Si | gnature) | |
| (Owner's Mailing Address) Solve 191 | (City) | (State) | (Zip Code) |
| BLM AZ SIATE OFF (Mark a Seald - amen s, and a) | 493 (Owner's Si | gnature) | |
| (Owner's Mailing Address) | _ (City) | (State) | (Zip Code) |

| (Owner's Name - Please Print) | (Owr | ner's Signature) | |
|-------------------------------|--------|------------------|------------|
| (Owner's Mailing Address) | (City) | (State) | (Zip Code) |
| (Owner's Name - Please Print) | (Owr | ner's Signature) | |
| (Owner's Mailing Address) | (City) | (State) | (Zip Code) |
| (Owner's Name - Please Print) | (Owi | ner's Signature) | |
| (Owner's Mailing Address) | (City) | (State) | (Zip Code |
| (Owner's Name - Please Print) | (Own | ner's Signature) | |
| (Owner's Mailing Address) | (City) | (State) | (Zip Code |

INSTRUCTIONS

- 1. This certification is made under the provisions of 43 U.S.C. § 1744 and 30 U.S.C. §28-28k and the regulations thereunder (43 CFR Part 3830).
- 2. The claimant(s) must fill in the dates in paragraph 1 for the beginning and ending of the assessment year for which this waiver is sought.
- 3. The claimant(s) must fill in the date in paragraph 2 for the beginning of the assessment year for which this waiver is sought.
- 4. All claim and site names and BLM serial numbers must be listed for the mining claims, mill sites, and tunnel sites for which the waiver is sought.
- 5. All owners of the mining claims, mill sites, and tunnel sites and their addresses must be given.

false, fictitious or fraudulent statements or representations as to any matter within its jurisdiction.

- 6. This waiver form must be signed by all the claimants or their designated agent, in original form. If an agent is designated, a notarized designation of agent, signed by all of the claimants with proper address given, must be submitted with this waiver.
- 7. This form must be filed no later than September 1st for the upcoming assessment year in the BLM State Office where the mining claims or sites are recorded, or the waiver cannot be granted by the BLM. (Example: To obtain a waiver for the assessment year 2012, which begins on September 1, 2011, you must qualify for and file for a waiver no later than September 1, 2011, in the proper BLM State Office.)
- 8. For all mining claims which require assessment work, you must record an affidavit of labor on or before the December 30th immediately following the filing of this waiver. For all other mining claims or sites waived, you must record a notice of intent to hold on or before the December 30th immediately following the filing of this waiver.
- 9. Mill and tunnel sites may also be listed on this waiver and be waived from payment of the maintenance fee. A notice of intent to hold for these sites is required to be filed by the December 30th following the filing of this waiver.

SEPOR OFFICIAL DISE ONLY

SEPOR OFFICIAL DISE ONLY

SEPOR OFFICIAL DISE ONLY

OFFICIAL DISE ONLY

OFFICIAL DISE ONLY

Form 3830-2 (October 2013)

UNITED STATES DEPARTMENT OF THE INTERIOR BUREAU OF LAND MANAGEMENT



MAINTENANCE FEE WAIVER CERTIFICATION

SEE INSTRUCTIONS ON PAGE 2

FORM APPROVED OMB NO. 1004-0114 Expires: October 31, 2016

(Owner's Signature)

(State)

(Zip Code)

(City)

427887

| This small miner waiver is filed for the assessment year beginning on September 1, | g claim listed prior to filing this waiver a nagement (BLM) by the December 30th ue under 30 U.S.C. 28 (for those claims h following the filing of this waiver. It and be waived from payment of the man following the filing of this waiver. U.S.C. 1001, the filing or recording of a secent five years, or both. | eral lands in the U nd understand tha following the fili in their first assess intenance fee, and | at by filing this form, ng of this waiver. sment year only), d that a notice of |
|--|---|---|--|
| CLAIM OR SITE NAME | BLM RECORD | ATION SERIA | I. NUMBER |
| | | , | |
| 1105 1105 1013 | AMC | 42788 | 5 / |
| 2. 3. | | | |
| 4. | | | |
| 5. | | | |
| 6. | | | |
| 7. | • |) 3 E | |
| 8. | |) | |
| 9. | | ्रे इं | M |
| 10. | × | N S | R |
| | <u>P</u> | | K |
| The owner(s) (claimants) of the above mining claims and sites are: Michael A Kelley (Owner's Name - Please Print) 28/00 A. Pierce Farry Ad (Owner's Mailing Address) | Muh g (Owner's Sig lead view (City) | W OFF | 86444 (Zip Code) |
| (Owner's Name - Please Print) | (Owner's Sig | gnature) | |
| (Owner's Mailing Address) | (City) | (State) | (Zip Code) |
| (Owner's Name - Please Print) | (Owner's Sig | gnature) | <u> </u> |
| (Owner's Mailing Address) | (City) | (State) | (Zip Code) |
| | | | |

(Owner's Name - Please Print)

(Owner's Mailing Address)

| (Owner's Name - Please Print) | RECEIVED wner's Signature) BLM AZ STATE OFFICE | | | |
|-------------------------------|--|------------------|------------|--|
| (Owner's Mailing Address) | (City) AUG-29-P- | (State) | (Zip Code) | |
| (Owner's Name - Please Print) | PHOENIX. ARIZA | nen s Signature) | | |
| (Owner's Mailing Address) | (City) | (State) | (Zip Code) | |
| (Owner's Name - Please Print) | (Ow | ner's Signature) | | |
| (Owner's Mailing Address) | (City) | (State) | (Zip Code) | |
| (Owner's Name - Please Print) | (Ow | ner's Signature) | | |
| (Owner's Mailing Address) | (City) | (State) | (Zip Code) | |

INSTRUCTIONS

- 1. This certification is made under the provisions of 43 U.S.C. § 1744 and 30 U.S.C. §28-28k and the regulations thereunder (43 CFR Part 3830).
- 2. The claimant(s) must fill in the dates in paragraph 1 for the beginning and ending of the assessment year for which this waiver is sought.
- 3. The claimant(s) must fill in the date in paragraph 2 for the beginning of the assessment year for which this waiver is sought.
- 4. All claim and site names and BLM serial numbers must be listed for the mining claims, mill sites, and tunnel sites for which the waiver is sought.
- 5. All owners of the mining claims, mill sites, and tunnel sites and their addresses must be given.

false, fictitious or fraudulent statements or representations as to any matter within its jurisdiction.

- 6. This waiver form must be signed by all the claimants or their designated agent, in original form. If an agent is designated, a notarized designation of agent, signed by all of the claimants with proper address given, must be submitted with this waiver.
- 7. This form must be filed no later than September 1st for the upcoming assessment year in the BLM State Office where the mining claims or sites are recorded, or the waiver cannot be granted by the BLM. (Example: To obtain a waiver for the assessment year 2012, which begins on September 1, 2011, you must qualify for and file for a waiver no later than September 1, 2011, in the proper BLM State Office.)
- 8. For all mining claims which require assessment work, you must record an affidavit of labor on or before the December 30th immediately following the filing of this waiver. For all other mining claims or sites waived, you must record a notice of intent to hold on or before the December 30th immediately following the filing of this waiver.
- 9. Mill and tunnel sites may also be listed on this waiver and be waived from payment of the maintenance fee. A notice of intent to hold for these sites is required to be filed by the December 30th following the filing of this waiver.

FOR OFFICIAL USE ONLY

NOTICES

The Privacy Act and 43 CFR 2.48(d) require that you be furnished the following information in connection with the information requested by this form.

AUTHORITY: 30 U.S.C. 28f and 43 CFR part 3835 permit collection of the information requested by this form.

PRINCIPAL PURPOSE: The BLM will use the information you provide to verify that the owner(s) (claimants(s)) of a mining claim has/have complied with 30 U.S.C. 28f and 43 CFR part 3835 and is/are entitled to perform assessment work in lieu of paying the maintenance fee for the mining claims listed on this form.

ROUTINE USES: The BLM will only disclose this information in accordance with the provisions at 43 CFR 2.56(b) and (c). EFFECT OF NOT PROVIDING INFORMATION: Disclosure of the requested information is required by 30 U.S.C. 28f and 43 CFR part 3835 for those claimants qualified to request the small miner waiver allowed. Failure to submit all the requested information or to complete this form will delay the BLM's processing of the form and may preclude the BLM's acceptance of the maintenance fee waiver request, which may result in forfeiture of the mining claim or site by the claimant.

The Paperwork Reduction Act requires us to inform you that:

The BLM collects this information to determine whether or not you are qualified for waiver of maintenance fees. Submission of the requested information is necessary to obtain or retain a benefit.

You do not have to respond to this or any other Federal agency-sponsored information collection unless it displays a currently valid OMB control number.

BURDEN HOURS STATEMENT: Public reporting burden for this form is estimated to average 20 minutes per response, including the time for reviewing instructions, gathering and maintaining data, and completing and reviewing the form. You may submit comments regarding the burden estimate or any other aspect of this form to: U.S. Department of the Interior, Bureau of Land Management (1004-0114), Bureau Information Collection Clearance Officer (WO-630), Mail Stop 401 LS, 1849 C St., N.W., Washington, D.C. 20240.

BLM AZ STATE OFFICE

Miku Kelley 28100 H. Pierce Ferry Rd Mendurer, AZ 86444



BLM AZ STATE OFFICE

ON AUG 29 P 3 IF
PHOENIX, ARIZONA

Buren OF Land Mannement

AZ STATE OFFICE

ONE N. CRATINA AUR, SU.T. 800

Phx, AZ 85004 - 4427

EECC4-442700

....

Form 3830-2 (October 2013)

UNITED STATES DEPARTMENT OF THE INTERIOR BUREAU OF LAND MANAGEMENT



MAINTENANCE FEE WAIVER CERTIFICATION

SEE INSTRUCTIONS ON PAGE 2

1

FORM APPROVED OMB NO. 1004-0114

Expires: October 31, 2016

127887

BLM RECORDATION SERIAL NUMBER

| . This small miner waiver is filed for the assessment year beginning on September 1, 20 | and ending on September 1, 20/ | 1 |
|---|--------------------------------|---|
|---|--------------------------------|---|

- 2. The undersigned and all related parties owned ten or fewer mining claims, mill, or tunnel sites located and maintained on Federal lands in the United States of America on September 1, 2018
- 3. The undersigned have performed the assessment work required by law for each mining claim listed prior to filing this waiver and understand that by filing this form, the undersigned must file an affidavit of assessment work with the Bureau of Land Management (BLM) by the December 30th following the filing of this waiver.
- 4. The undersigned understand that if the assessment work obligation has not yet come due under 30 U.S.C. 28 (for those claims in their first assessment year only), a notice of intent to hold reciting this condition must be recorded by the December 30th following the filing of this waiver.
- 5. The undersigned understand that mill and tunnel sites may also be listed on this waiver and be waived from payment of the maintenance fee, and that a notice of intent to hold for these sites is required to be filed with the BLM by the December 30th following the filing of this waiver.
- 6. The undersigned understand and acknowledge that pursuant to 43 U.S.C. 1212 and 18 U.S.C. 1001, the filing or recording of a false, fictitious, or fraudulent document with the BLM may result in a fine of up to \$250,000, a prison term not to exceed five years, or both.
- 7. The mining claims, mill or tunnel sites for which this waiver from payment of the maintenance fees is requested are:

CLAIM OR SITE NAME

| 1. LIM PROSPECTORS | AMC 4 | 2788 | 7 |
|--|---------------------------------------|--|--|
| 2. | | | |
| 3. | | | 4 |
| 4. | -657) | 7 8 | = |
| 5. | | PHOE | > |
| 6. | | Z 6 | SE |
| 7. | | × w | 景 岛 |
| 3. | | ₹ 0 | 州新 |
| 9. | | P 3: 0 ARIZONA | 90 |
| 10. | A3 (2) | D O | <u> </u> |
| The owner(s) (claimants) of the above mining claims and sites are: | 5. | | |
| VINCENT PUSHINAITIS | Vincent Pus (Owner's S MEADVIEW | hinaite | 0 |
| (Owner's Name - Please Print) | (Owner's S | Signature) | |
| PO 777 | MEADVIEW | HZ | 86444 |
| (Owner's Mailing Address) | (City) | (State) | (Zip Code) |
| | | | |
| (Owner's Name - Please Print) | (Owner's S | Signature) | |
| (Owner's Mailing Address) | (City) | (State) | (Zip Code) |
| (Owner's Name - Please Print) | (Owner's S | Signature) | |
| | | 3 | |
| (Owner's Mailing Address) | (City) | (State) | (Zip Code) |
| | | | |
| (Owner's Name - Please Print) | (Owner's S | Signature) | Periodical state of the state o |
| (Owner's Mailing Address) | (City) | (State) | (Zip Code) |
| Continued on page 2) | | Minimum and the state of the st | |

| | The second second | | |
|---|---|-----------------------|------------------|
| (Owner's Name - Please Print) | (Owner's | Signature) | 1 |
| (Owner's Mailing Address) | (City) A & CAPPE | OFFIC(State) | (Zip Code) |
| | 20100IAUBUS B IF | Pappi | |
| (Owner's Name - Please Print) | PHOTEOR N. A.FA | Signature) | |
| (Owner's Mailing Address) | (City) N. | (State) | (Zip Code) |
| | 1000年6月 | | |
| (Owner's Name - Please Print) | (Owner's Signature) | | |
| (Owner's Mailing Address) | (City) | (State) | (Zip Code) |
| (Owner's Name - Please Print) | (Owner's Signature) | | |
| (Owner's Mailing Address) | (City) | (State) | (Zip Code) |
| B U.S.C. 1001 and 43 U.S.C. 1212 make it a crime for any person know lse, fictitious or fraudulent statements or representations as to any matt | vingly and willfully to make to any departmenter within its jurisdiction. | nt or agency of the l | United States an |

INSTRUCTIONS

- 1. This certification is made under the provisions of 43 U.S.C. § 1744 and 30 U.S.C. §28-28k and the regulations thereunder (43 CFR Part 3830).
- 2. The claimant(s) must fill in the dates in paragraph 1 for the beginning and ending of the assessment year for which this waiver is sought.
- 3. The claimant(s) must fill in the date in paragraph 2 for the beginning of the assessment year for which this waiver is sought.
- 4. All claim and site names and BLM serial numbers must be listed for the mining claims, mill sites, and tunnel sites for which the waiver is sought.
- 5. All owners of the mining claims, mill sites, and tunnel sites and their addresses must be given.
- 6. This waiver form must be signed by all the claimants or their designated agent, in original form. If an agent is designated, a notarized designation of agent, signed by all of the claimants with proper address given, must be submitted with this waiver.
- 7. This form must be filed no later than September 1st for the upcoming assessment year in the BLM State Office where the mining claims or sites are recorded, or the waiver cannot be granted by the BLM. (Example: To obtain a waiver for the assessment year 2012, which begins on September 1, 2011, you must qualify for and file for a waiver no later than September 1, 2011, in the proper BLM State Office.)
- 8. For all mining claims which require assessment work, you must record an affidavit of labor on or before the December 30th immediately following the filing of this waiver. For all other mining claims or sites waived, you must record a notice of intent to hold on or before the December 30th immediately following the filing of this waiver.
- 9. Mill and tunnel sites may also be listed on this waiver and be waived from payment of the maintenance fee. A notice of intent to hold for these sites is required to be filed by the December 30th following the filing of this waiver.

FOR OFFICIAL USE ONLY

V Pus Hiw AITIS PO 774 MEADVIEW, AZ86444

LEHIIGH WALLEY PA 180

29 JULIG 2016 PM 4 L



BLM IN, CENTRALAVE STE 800 PHOENIX AZ 85004 PHOENIX AZ 85004

B5004-442700

OFFICIAL RECORDS OF MOHAVE COUNTY CAROL MEIER, COUNTY RECORDER



08/27/2015 04:40 PM Fee: \$10.00

PAGE: 1 of 2


427887

| NOTICE OF INTENTION TO HOLD MINING CLAIMS/SITES When Recorded Return Document to: VINCENT PUSHINITIS 120E WHITMOREDR POJITH Mendulow AZ 86444 | BLM Date Stamp | PHOENIX, ARIZ | 2015 SEP 25 F | RECEIVE N.Z. STATE |
|--|--------------------------------------|---------------|---------------|-----------------------|
| Check here if this is a change of address. Telephone: | | ZONA | 2:0 | |
| E-mail Address: | | | ۔ | |
| I (We) intend to hold the claims(s) and/or site(s) listed below for the cale file a Notice of Intent to Hold in the county where the claim (s) is located Reason for filing a Notice of Intent to Hold instead of an assessment wo Maintenance fee was paid to maintain claim(s) during this assessment Mill or tunnel sites. Claim(s) was located during the current assessment year. BLM has deferred assessment work (attach copy of decision grantic deferment including date petition was filed.) | l. rk filing (check nent year. | one): | | |

| Line No. | AMC NUMBER | CLAIM/SITE NAME | COUNTY RECORDER DATA (If available) | TWP | RNG | SEC |
|-------------|---------------|-----------------|-------------------------------------|-----|------|-----|
| 1 | AMC 1388 | LMD PROSPECTORS | | 30N | 1710 | 34 |
| 2 | | | | | | |
| 3 | | | | | | |
| 4 | | | | | | |
| 5 | | | | | | |
| 6 | | | | | | |
| 7 | | | | | | |
| 8 | | | | | | |
| 9 | | | | | | |
| 10 | / | | | | | |

Document not Required. Ho fees paid. Not entered in LR2000. HT

Form: MCF110 Revised July 2014 Page 1 of 2 NOTICE OF INTENTION TO HOLD MINING CLAIMS/SITES page 2




| 1. State of Arizona, County of Moltinite |
|--|
| 2.1 (Name) VINCE PUSHINAITIS |
| 3. Reside at (Address) 120 EW HIT MURESTR POTTY |
| City Mendulew County MelanueState AZ Zip Seath being duly sworn, depose and say that I am a citizen of the United States, more than eighteen years of age, that all of the facts set forth in this notice, subject to the provisions and penalties of 18 U.S.C. 1001 pertaining to the filing of false, fictitious, or fraudulent statements with the United States, are true and correct according to the best of my knowledge, information and belief. |
| 4. Owner's name and address (If not shown in Items 1-3 above). |
| |

5. Dated: 8-27-15 Signature: Vincent Preskerico Tes

Bureau of Land Management Arizona State Office www.blm.gov/az
> Form: MCF110 Revised July 2014 Page 2 of 2

OF INTENTION TO HOLD MINING CLAIMS/SITES




| 1. State of Arizona, County of MoHave | Country AMC-427887 |
|--|---|
| 2.1 (Name) /// (NAS) | cella |
| 3. Reside at (Address) 28/00 N. | Pierce Ferry Ad |
| City Mend View County Moth and say that I am a citizen of the United States, more notice, subject to the provisions and penalties of 1 | State NZ Zip S6494 being duly sworn, depose and than eighteen years of age, that all of the facts set forth in this 18 U.S.C. 1001 pertaining to the filing of false, fictitious, or frauduler prrect according to the best of my knowledge, information and belief |
| 4. Owner's name and address (If not shown in Itel | ms 1-3 above) |
| • | |
| 5. Dated: 8741/ Signature: | A Milas |
| | |
| Bureau of Land Management Arizona State Office www.blm.gov/az | No. of Claims: x \$10 = Check No: Init Receipt No.: For BLM Use Only |
| | |

SUCCORDED AND SWORN TO BEFORE ME

THE LOW OR SEPTEMBE ZOIL

BY Me have A Kelley A Company of the Company of the



Michael A. Kelley Mill They Re

Form: MCF110 Revised July 2014 Page 2 of 2

This form is available from the Arizona Geological Survey and may be reproduced.

427887

WHEN RECORDED RETURN TO: MICHAEL A KELLEY 28100 N. PIERCE FERRY RD MEADVIEW, AZ 86444 FEE# 2015039655

OFFICIAL RECORDS OF MOHAVE COUNTY CAROL MEIER, COUNTY RECORDER



09/04/2015 10:29 AM Fee: \$10.00

PAGE: 1 of 2

NOTICE OF INTENTION TO HOLD MINING CLAIM/SITES

NO MONEY FOR

2015 SEP 25 P 2: 09

Mellet 28/00 N Pierce Ferry Rd Mend Ving MT 86444

2015 SEP 25 P 2: 03

PHOENIX, ARIZONA

PHOENIX AZ 852 23 SEP '15 PM 11 L



Buneau or LAND MANAGENT AZ STATE OFFICE ONE North CENTRAL AVE SUITE 800 Phx, AZ 85004-4427

85004442700

Bapatalpathpathpapathathpapathplanathpapathpl

OTENIA BELLINI DE LA TORES DE TOTES DE

Form 3830-2 (October 2013)

U ED STATES DEPARTMENT OF THE INTERIOR BUREAU OF LAND MANAGEMENT

535 N



FORM APPROVED OMB NO. 1004-0114 Expires: October 31, 2016

427887

MAINTENANCE FEE WAIVER CERTIFICATION

SEE INSTRUCTIONS ON PAGE 2

- 1. This small miner waiver is filed for the assessment year beginning on September 1, 20/5 and ending on September 1, 20/6
- 2. The undersigned and all related parties owned ten or fewer mining claims, mill, or tunnel sites located and maintained on Federal lands in the United States of America on September 1, 26/5.
- 3. The undersigned have performed the assessment work required by law for each mining claim listed prior to filing this waiver and understand that by filing this form, the undersigned must file an affidavit of assessment work with the Bureau of Land Management (BLM) by the December 30th following the filing of this waiver.
- 4. The undersigned understand that if the assessment work obligation has not yet come due under 30 U.S.C. 28 (for those claims in their first assessment year only), a notice of intent to hold reciting this condition must be recorded by the December 30th following the filing of this waiver.
- 5. The undersigned understand that mill and tunnel sites may also be listed on this waiver and be waived from payment of the maintenance fee, and that a notice of intent to hold for these sites is required to be filed with the BLM by the December 30th following the filing of this waiver.
- 6. The undersigned understand and acknowledge that pursuant to 43 U.S.C. 1212 and 18 U.S.C. 1001, the filing or recording of a false, fictitious, or fraudulent document with the BLM may result in a fine of up to \$250,000, a prison term not to exceed five years, or both.
- 7. The mining claims, mill or tunnel sites for which this waiver from payment of the maintenance fees is requested are:

| CLAIM OR SITE NAME | BLM RECORDATION SERIA | AL NUMBER |
|--|--|------------|
| 1. LMD PROSPECTORS | AMC 427887 | ✓ |
| 2. | | |
| 3. | | |
| 4. | | |
| 5. | | |
| 6. | | |
| 7. | | |
| 8. | | |
| 9. | | |
| 10. | | - " N |
| The owner(s) (claimants) of the above mining claims and sites are: | | |
| The owner(s) (claimains) of the above mining claims and sites are. | | |
| LAURA GEORGE PEZZA | JAZ RO | |
| (Owner's Name - Please Print) | (Owner's Signature) | |
| 3145 E. Flamingo Rel F1073 Z. JAS L | legas Nu | 8912/ |
| (Øwner's Mailing Address) | (City) (State) | (Zip Code) |
| | 00 000 | |
| Dominick PEZZA | (Owner's Signature) | _ |
| (Owner's Name - Please Print) | | 09/x0 |
| 6600 COASFAI Breeze CT LAS | $\frac{VQQV}{\text{(City)}}$ $\frac{NQ}{\text{(State)}}$ | (Zip Code) |
| (Owner's Mailing Address) | (City) | |
| | | |
| (Owner's Name - Please Print) | (Owner's Signature) | |
| (Owner's Mailing Address) (Owner's Mailing Address) (2) Born Fite Statements attached | | |
| (Owner's Mailing Address) | (City) (State) | (Zip Code) |
| 4MD = 21/4 - 61/46 | | |
| (2) Bonon Fite Startements attached | (Owner's Signature) | |
| Dawa G. Perra (Owner's Name - Please Print) 21:11 | ITEREN | |
| (Owner's Mailing Address) (2) Borna Fide Statements attached (2) Borna Fide Statements attached (Owner's Name - Please Print) (Owner's Mailing Address) (Continued on page 2) | S-(City) 1 2015 (State) | (Zip Code) |
| (Continued on page 2) | | |
| BY: | KZ NW-1 | 229/10/18 |

| (Owner's Name - Please Print) | (Owner's Signature) | | | |
|-------------------------------|---------------------|-------------------|-----------|--|
| (Owner's Mailing Address) | (City) | (State) | (Zip Code | |
| (Owner's Name - Please Print) | (Own | vner's Signature) | | |
| (Owner's Mailing Address) | (City) | (State) | (Zip Code | |
| (Owner's Name - Please Print) | (Owner's Signature) | | | |
| (Owner's Mailing Address) | (City) | (State) | (Zip Code | |
| (Owner's Name - Please Print) | (Owner's Signature) | | | |
| (Owner's Mailing Address) | (City) | (State) | (Zip Code | |

INSTRUCTIONS

- 1. This certification is made under the provisions of 43 U.S.C. § 1744 and 30 U.S.C. §28-28k and the regulations thereunder (43 CFR Part 3830).
- 2. The claimant(s) must fill in the dates in paragraph 1 for the beginning and ending of the assessment year for which this waiver is sought.
- 3. The claimant(s) must fill in the date in paragraph 2 for the beginning of the assessment year for which this waiver is sought.
- 4. All claim and site names and BLM serial numbers must be listed for the mining claims, mill sites, and tunnel sites for which the waiver is sought.
- 5. All owners of the mining claims, mill sites, and tunnel sites and their addresses must be given.

false, fictitious or fraudulent statements or representations as to any matter within its jurisdiction.

- 6. This waiver form must be signed by all the claimants or their designated agent, in original form. If an agent is designated, a notarized designation of agent, signed by all of the claimants with proper address given, must be submitted with this waiver.
- 7. This form must be filed no later than September 1st for the upcoming assessment year in the BLM State Office where the mining claims or sites are recorded, or the waiver cannot be granted by the BLM. (Example: To obtain a waiver for the assessment year 2012, which begins on September 1, 2011, you must qualify for and file for a waiver no later than September 1, 2011, in the proper BLM State Office.)
- 8. For all mining claims which require assessment work, you must record an affidavit of labor on or before the December 30th immediately following the filing of this waiver. For all other mining claims or sites waived, you must record a notice of intent to hold on or before the December 30th immediately following the filing of this waiver.
- 9. Mill and tunnel sites may also be listed on this waiver and be waived from payment of the maintenance fee. A notice of intent to hold for these sites is required to be filed by the December 30th following the filing of this waiver.

FOR OFFICIAL USE ONLY

THOUSE OFFICIAL USE ONLY

THOUSE OFFICIAL USE ONLY

(Continued on page 3)

(Form 3830-2, page 2)

Laura Stoonge Tagow Am a 1 of the members of Claim I AMC-427887 Sec 34, T 304 R17W Saloluss 31450 C. florungo Red #1073 Los Vegas TV. I have a bonoxed wifeest in Jis Claum & O located good faith O Certify Hat the Claim is may being Tocated for the benefix of a Company, Expection of ofthe as constler welve and increase to gover additional acceptance with the in accordance with the law.

Same. Weki Jee Han

acknowledged he executed the

Form 3830-2 , (October 2013)

(Continued on page 2)

BUREAU OF LAND MANAGEMENT



OMB NO. 1004-0114

Expires: October 31, 2016

BLM RECORDATION SERIAL NUMBER

NW- RE Yeolis

MAINTENANCE FEE WAIVER CERTIFICATION

SEE INSTRUCTIONS ON PAGE 2

2015 This small miner waiver is filed for the assessment year beginning on September 1, 2014 and ending on September 1, 2015

- 2. The undersigned and all related parties owned ten or fewer mining claims, mill, or tunnel sites located and maintained on Federal lands in the United States of America on September 1, 2018
- The undersigned have performed the assessment work required by law for each mining claim listed prior to filing this waiver and understand that by filing this form, the undersigned must file an affidavit of assessment work with the Bureau of Land Management (BLM) by the December 30th following the filing of this waiver.
- 4. The undersigned understand that if the assessment work obligation has not yet come due under 30 U.S.C. 28 (for those claims in their first assessment year only), a notice of intent to hold reciting this condition must be recorded by the December 30th following the filing of this waiver.
- The undersigned understand that mill and tunnel sites may also be listed on this waiver and be waived from payment of the maintenance fee, and that a notice of intent to hold for these sites is required to be filed with the BLM by the December 30th following the filing of this waiver.
- The undersigned understand and acknowledge that pursuant to 43 U.S.C. 1212 and 18 U.S.C. 1001, the filing or recording of a false, fictitious, or fraudulent document with the BLM may result in a fine of up to \$250,000, a prison term not to exceed five years, or both.
- 7. The mining claims, mill or tunnel sites for which this waiver from payment of the maintenance fees is requested are:

CLAIM OR SITE NAME

| BEIN RECORDITI | i i o i i o b i di i | BITOMBER | |
|----------------|--|---|--|
| AMC | 42. | 7887 | V |
| (2) | | | |
| = | 25 | | |
| m | a Ba | | |
| · × | (0) | | |
| | 00 | | |
| 70 | T MM | 2 | |
| 9 | w T | | |
| > | 0 0 | <u> </u> | |
| | · · · · · | | |
| | | | |
| | | | |
| ut Sushe | noute | | _ |
| (Owner's Signa | ature) | | |
| (City) | (State) | (Zip Code | .) |
| 19hl | | | _ |
| | | | . , |
| Ter | | 8644 | 4 |
| (City) | (State) | (Zip Code |) |
| | | | |
| (Owner's Signa | ature) | | |
| (City) | (State) | (Zip Code | |
| | | | |
| (Owner's Signa | nture) | | - |
| | | | |
| | (City) (Owner's Signal (City) (Owner's Signal (City) | (Owner's Signature) (Owner's Signature) (Owner's Signature) | (Owner's Signature) (Owner's Signature) (Owner's Signature) (Owner's Signature) (City) (State) (Zip Code (Zip Code (Zip Code (Zip Code (Zip Code (Zip Code (Zip Code |

| (Owner's Name - Please Print) | (Owr | ner's Signature) | |
|-------------------------------|---------------------|------------------|------------|
| (Owner's Mailing Address) | (City) | (State) | (Zip Code) |
| (Owner's Name - Please Print) | (Owner's Signature) | | |
| (Owner's Mailing Address) | (City) | (State) | (Zip Code) |
| (Owner's Name - Please Print) | (Owner's Signature) | | |
| (Owner's Mailing Address) | (City) | (State) | (Zip Code) |
| (Owner's Name - Please Print) | (Owner's Signature) | | |
| (Owner's Mailing Address) | (City) | (State) | (Zip Code) |

INSTRUCTIONS

- 1. This certification is made under the provisions of 43 U.S.C. § 1744 and 30 U.S.C. §28-28k and the regulations thereunder (43 CFR Part 3830).
- 2. The claimant(s) must fill in the dates in paragraph 1 for the beginning and ending of the assessment year for which this waiver is sought.
- 3. The claimant(s) must fill in the date in paragraph 2 for the beginning of the assessment year for which this waiver is sought.
- 4. All claim and site names and BLM serial numbers must be listed for the mining claims, mill sites, and tunnel sites for which the waiver is sought.
- 5. All owners of the mining claims, mill sites, and tunnel sites and their addresses must be given.
- 6. This waiver form must be signed by all the claimants or their designated agent, in original form. If an agent is designated, a notarized designation of agent, signed by all of the claimants with proper address given, must be submitted with this waiver.
- 7. This form must be filed no later than September 1st for the upcoming assessment year in the BLM State Office where the mining claims or sites are recorded, or the waiver cannot be granted by the BLM. (Example: To obtain a waiver for the assessment year 2012, which begins on September 1, 2011, you must qualify for and file for a waiver no later than September 1, 2011, in the proper BLM State Office.)
- 8. For all mining claims which require assessment work, you must record an affidavit of labor on or before the December 30th immediately following the filing of this waiver. For all other mining claims or sites waived, you must record a notice of intent to hold on or before the December 30th immediately following the filing of this waiver.
- 9. Mill and tunnel sites may also be listed on this waiver and be waived from payment of the maintenance fee. A notice of intent to hold for these sites is required to be filed by the December 30th following the filing of this waiver.

FOR OFFICIAL USE ONLY

Form 3830-4 (October 2013)

(Continued on page 2)

UNITED STATES
DEPARTMENT THE INTERIOR
BUREAU OF LAND MANAGEMENT

ATES FORM APPROVED
HE INTERIOR OMB NO.: 1004-0114
Expires: October 31, 2016

421887

AFFIDAVIT OF ANNUAL ASSESSMENT WORK

| WHEN RECORI | DED, MAIL DOCUMENT T | O : | | | | |
|------------------|--|------------|--------------|--------------|----------------------|--------------------------------|
| NAME: VINC | IENT PRus Hi | NATI | Tis | | | |
| ADDRESS: Po | 774 | | | | | |
| CITY, STATE, ZII | P. Mendview A. | 280 | 6444 | FOR CO | UNTY RECORDER'S | SUSE |
| | | | | | No. of Claims | |
| | | | | | x \$10/claim | |
| | | | | | Total due BLM \$ | |
| TO ALL WHOM | IT MAY CONCERN: | | | | | |
| September 1, | ss, or equivalent value adde 2015 for the following 2016, in the State | contig | uous unpate | ented mining | claim(s), located in | t year ending the County of |
| BLM Serial No. | Name of Claim | Exa | mple: 13N 5E | 14 MDM | Book and Page No. | Date |
| AMC42188 | 1 LMD PROSPECTOR | 5 3 | * | | 1 | |
| | | BON | 1761 | | 2015 PHC | 0 |
| | | | | | - | 1>- |
| | | | | | AUG 28 P | |
| | | | | | <u>></u> | |
| | | | | | | 55 |
| | | | | | W ANO | |
| | | | | | D 0 | řń |
| | | | | | | |
| | | | | | | |
| | | | | | | |
| | | | | | | |
| | | | | | EIPT #33815 | 01 |

2. Type of labor and improvements (specify what was done and give the total value for that labor and improvement to show at least \$100 for each claim). If a geological, geochemical, or geophysical survey was performed, as per 30 U.S.C. 28-1, reference the title of the report of survey, give cost and date of the survey and report, and indicate it was filed with the County Recorder:

| Description of Work Performed | Value of Work Performed | Date Work Was Performed |
|-----------------------------------|----------------------------|----------------------------|
| Pick up Trash (Rusty CHAS GLASS) | 100 | |
| | 4 | |
| | | |

3. Name and mailing address of each person who performed the labor and improvements:

| Name (please print) | Current Mailing Address (please print) PO 774 MEADVIEW AZ 86444 28100 H. Prerce Fung By Mendvin A |
|---|---|
| Michel Ar Kelly | 28100 H. Prerce Ferry By Menduin, A |
| | |
| A Name and mailing address of each pers | son who holds and claims the subject mining claim(s) for the valuab |

minerals contained therein. Be sure to indicate if there is a change of address:

| Name (please print) | Current Mailing Address (please print) |
|---------------------|---|
| | 2015 PHC |
| | |
| | × 28 |
| | — R T T T T T T T T T T T T T T T T T T |
| | |
| | D 0 0 |

5. The undersigned testifies that on the date of 1709457 14 required by law were erected upon the subject claim(s), and all notices required by law were posted on the subject claim(s) or copies thereof were in place, and at said date, each corner monument bore or contained

| markings sufficient to appropriately designate the corner of the claim to which it pertains and the name of th claim(s). |
|---|
| I hereby certify under penalty of perjury under the laws of the State of Arizona that the foregoing statements are true and correct: Date: 8-/4-/5 (Signature of person responsible for above statement) |
| Title 18 U.S.C. 1001 and 43 U.S.C. 1212 make it a crime for any person knowingly and willfully to make to any department or agency of the United States any false, fictitious or fraudulent statements or representations as to any matter within its jurisdiction. |
| Nøtary Block |

| Protary Block | 1 |
|---|--|
| SUBSCRIBED AND SWORM TO before me this 14 day of HUGO | nt 20 15 |
| Ву: | |
| Title: | Thomas R Carrington |
| My Commission Expires: Youth 28 2016 | Notary Public Mohave County, Arizona My Comm. Expires 03-28-16 |
| | |

INSTRUCTIONS

- 1. This is an optional form that may be used to satisfy the requirements for the Bureau of Land Management (BLM) under the provisions of 43 U.S.C. §1744 and 30 U.S.C. §28-28d and the regulations thereunder (43 CFR part 3835). Since local and State laws may vary, you should contact your local and State agencies where the claims are located to ensure all applicable laws and requirements are satisfied.
- 2. The claimant(s) must fill in the date in paragraph 1 for the applicable assessment year and the county and state where the claims are located.
- 3. All claim names, BLM serial numbers, legal descriptions, and original county recording information must be listed for the claims pertaining to this assessment notice.
- 4. The claimant(s) must complete paragraph 2 listing all labor or improvements which was performed on or did benefit the subject mining claims. The value and date of the labor or improvements must also be listed. The total amount of labor or improvements can be listed, but the total expenditure must equal at least \$100 for each claim.
- 5. The names and current mailing addresses of the person(s) performing the labor shall be listed in paragraph 3.
- 6. The name and current mailing address of each owner (claimant) of the claims shall be listed in paragraph 4. The mailing address shall be the owner's address and not the address of an agent or anyone representing the claimant. Be sure to note if there has been a change of address.
- 7. Paragraph 5 shall be completed to show the date it was verified that all monuments required by law were properly erected, all notices were posted, and that corners were appropriately designated for all claims listed.
- 8. An exact legible reproduction or duplicate (other than microfilm or other electronic media) this affidavit or another type of affidavit of assessment work that you file or will file in the county where each claim is located, must be filed with the BLM on or before December 30 of the calendar year in which the assessment year ends. For mill or tunnel sites, a separate notice of intent to hold must be filed with the BLM on or before December 30. Requirements for filing a notice of intent to hold can be found at 43 CFR 3835.33.
- 9. A processing fee of \$10 for each claim listed must be remitted to the BLM along with this or any other affidavit of assessment work.

SFICE 3: 05 ONA

NOTICES

THE PRIVACY ACT and 43 CFR 2.48(d) require that you be furnished with the following information in connection with the information requested by this form.

AUTHORITY: 30 U.S.C. §28-28d and 43 CFR part 3835 permit collection of the information requested by this form.

PRINCIPAL PURPOSE: The BLM will use the information you provide to document compliance with 43 U.S.C. 1744 and that assessment work has been completed in accordance with 30 U.S.C. § 28-28d and 43 CFR part 3835 in lieu of paying the maintenance fee for the mining claims listed on this form.

ROUTINE USES: The BLM will only disclose this information in accordance with the provisions at 43 CFR 2.56(b) and (c).

30 U.S.C. § 28-28d and 43 CFR part 3835 for claimants qualified to perform assessment work in lieu of paying the maintenance fee. Failure to submit all the requested information or to complete this form will delay the BLM's processing of the form and may preclude the BLM's acceptance of the assessment work information, which may result in forfeiture of the mining claim(s) by the claimant.

THE PAPERWORK REDUCTION ACT requires us to inform you that:

Use of this form is optional. You must perform assessment if a waiver to pay the maintenance fee has been requested. This form is provided to help you attest that annual assessment work has been completed in lieu of paying the maintenance fee for your claim(s). Submission of the requested information is necessary to obtain or retain a benefit.

You do not have to respond to this or any other Federal agency-sponsored information collection unless it displays a valid OMB control number.

BURDEN HOURS STATEMENT: The estimated public reporting burden for this form is 30 minutes per response, including the time for reviewing instructions, gathering and maintaining data, and completing and reviewing the form. You may submit comments regarding the burden estimate or any other aspect of this form to: U.S. Department of the Interior, Bureau of Land Management (1004-0114), Bureau Information Collection Clearance Officer (WO-630), 1849 C Street, N.W., Room 2134LM, Washington, D.C. 20240.

RECEIVED

RECEIV

| 28/0 28/0 Depho | eck here is this | rer (e AZ s is a change | Frit Rol 86 444 ge of address. | Hoo e Com | | | | |
|-----------------------------------|---|-------------------------------|---|---|----------------------|------------|--|---------------|
| AFFIDA | VIT OF PERF | ORMANCE | OF ANNUAL W | ORK | | | 2 P | <u> </u> |
| | | | MoHave A. Ken O N. Pi | | BLM Date Stamp | | 2015 AUG 28 P 3: 0 PHOENIX, ARIZONA | RECEIVED |
| State _/i eighteen U.S.C. 1 | Zip <u>86 99</u> years of age, 001 pertaining | bei and that al | I of the facts set fog of false, fictitious | pose and say that I am orth in this affidavit, sub, s, or fraudulent statemermation and belief. | iect to th | e provisio | nited States | nalties of 18 |
| 4. Owne 5. That I | r's name and a | address (If i | not shown in Items d with the mining of aim(s). Said conting | s 1-3 above), claim(s). The work and i guous group of claims, l | mprover listed on | this docu | re made by ment, are s | and at the |
| Line No. | AMC NUMBER | 1 | //SITE NAME | COUNTY RECORDE DATA (If available) | R | TWP | RNG | SEC |
| 1 | AMC 42 7887 | (MD | Prospectors | | | | | |
| 2 | | | | | | | | |
| 3 | | | | | | | | |
| 4 | | | | | | · | | |
| 5 | | | | | | | | |

Form: MCF108 Revised July 2014 Page 1 of 2

| | PHOENIX, ARIZONA BLM Date Stamp |
|--|---|
| 7 | |
| 8 | |
| 9 | |
| 10 | |
| 7. That the following persons were employed to perform Self 8. That the work and improvements performed were: Rusty Caws) Back Fills | Picky up Tash (MeTal, 9/45 |
| 9. Dated: <u>8-24-75</u> Signature: <u> </u> | Jelly - |
| SUBSCRIBED AND SWORN TO before me, a Notary | Public, this 24 day of AUGUST 20 15 |
| By: MICHAIL ANTHONY VILLY Notary Public Mulls My Commission Expires (14 19 2019) | Emilee Simmons Notary Public Mohave County, Arizona My Comm. Expires 04-19-19 |
| | No. of Claims: x \$10 = |
| Bureau of Land Management Arizona State Office | Check No.: Init |
| www.blm.gov/az | Receipt No.: |
| | For BLM Use Only |

Form: MCF108 Revised July 2014 Page 2 of 2

SUPPLEMENTAL ATTACHMENT May be used with the following forms for listing **BLM** additional mining claims: Date Check One. Stamp 28 Affidavit of Performance of Annual Work 6 Maintenance Fee Payment ☐ Notice of Intent to Hold Mining Claims $f \square$ Notice of Non-Liability for Labor and Materials Furnished 05

Quit claim Deed

| | | | | | - 01 | |
|-------------|---------------|---|--|-----|------|-----|
| LINE NO. | AMC NUMBER | CLAIM/SITE NAME | COUNTY RECORDER DATA (If available) | TWP | RNG | SEC |
| | 427887 AMC | Michael A. Kelly | | | | |
| | | | | | | |
| | | | | | | |
| | | | | | | , |
| | | | | Y | | |
| | | | | | | |
| | | | | | | |
| | | | | | | |
| | | | | | | |
| | | | | | | |
| | | , | | | | |
| | | | | | | |
| | | | | | | |
| | x. | | | | | |
| | | | | | | |
| | | | | | | |
| | | | | | | |
| | | | | | | |
| | | | | | | |
| | | | | | | |

Form MCF114 Revised July 2014

HNOR THESHIN AITIS

PO 774

MEADVIEW, AZ 86444

DeAR SIRS IN Reply ReFer To: 3800 (9310) PB AMCH27887

AMC 427887 L.M.D. PROSPECTORS

I (VINCENT P. PUSHINAITIS) AUTHORIZED AND AM
AWARETHAT JAM ISTED AS A LOCATOR ON THE LOCATION
NOTICE FOR (AMC H27887). I have a bonce fide
INTEREST IN THESE CHAINS AND I LOCATED THE CHAINS
FAITH I CERTIFY THAT TheSE CHAINS ARE IN YOUNG
CORPORATION, OR ANOTHER INDIVIDUAL IN CROCK TO GAIN
Add TIONAL ACREAGE THEY ARE NOT ENTITLED TO JAIN
ACE ORD BUTH THE LARCH,

SUBSCRIBED AND SWORN TO BEFORE ME

THIS 14 DAY OF ALOUST 1015

BY VINCANT MARCHAN AND MARCOUNTY, Arizona My Comm. Expires 03-28-16

White the state of the state

Keller 28100 N Pierce Ferry Ad Mend View AZ 86446

2015 AUG 28 P 2: 54

REQUESTED





1000



BURCAU OF LAND MAHASE MENT AZ STATE OFFice OHR HOTTH CENTERAL AUR SUITE 800 Phx, AZ 85004-4427

SECRESASS

*ւլլ]]]ի[ենելը[ել]եւ[ում[ի]]յյու[մ]]]ի[եւյլ]Մյյե*լը,,,,,,,,

Michael A Kelley 28100 N. Pierce Ferry Road Meadview, AZ 86444

In reply to 3800 (9310) $P \beta$

AMC427887 L.M.D. Prospectors

PHOENIX. ARIZONA

I Michael A. Kelley Authorized and am aware that I am listed as a locator on the location notice for AMC427887. I have a bona fide interest in these claims and I located the claims

independently, for my own self-interest and in good faith. I certify that these claims are in no way being located for the benefit of a company, corporation, or another individual in order to gain additional acreage they are not entitled to in

accordance with the law.

Emilee Simmons Notary Public Mohave County, Arizona My Comm. Expires 04-19-19

SUBSCRIBED AND SWORN TO BEFORE ME

DAY OF AUGUST

United States Department of the Interior Bureau of Land Management

Receipt

LANDS/RECREATION & PLANNING ONE N CENTRAL AVE PHOENIX, AZ 85004 -2203 Phone: 602-417-9200

No:

3381591

Transaction #: 3479886
Date of Transaction: 08/31/2015

CUSTOMER:

MICHAEL A KELLEY
28100 N PIERCE FERRY RD
MEADVIEW,AZ 86444-1813 US

| LINE # | QTY | DESCRIPTION | REMARKS | UNIT PRICE | TOTAL |
|-----------|------|---|--------------------------------------|---------------|---------|
| 1 | 1.00 | , | WAIVER - 1 2016 / POL - 1 2015 | - n/a - | 10.00 |
| | | | TOTA | AL: | \$10.00 |

| | | PAYMENT INFORMATION | | |
|---|-----------|---|-------------|------------|
| 1 | AMOUNT: | 10.00 | POSTMARKED: | 08/25/2015 |
| | TYPE: | CHECK | RECEIVED: | 08/28/2015 |
| | CHECK NO: | 166 | | |
| | NAME: | MAK | | |
| | 1 | PO BOX 26232 PRESCOTT VALLEY AZ 86312 US | | |

| REMARKS | |
|--|--|
| 2. Bonified Statements attached; Ovince P. E. Michael K. | |

This receipt was generated by the automated BLM Collections and Billing System and is a paper representation of a portion of the official electronic record contained therein.



| When Recorded Return Document to: Lawre Good Perzo | #10- | /50 | 42- | 7887 | 7 |
|--|---|------------------------|-----------------------------------|------------------------------------|------------|
| 3145 E. Flamingo RD APT 1073 Coes Vigus NV. 89/2/ Check Here is this is a change of address. Telephone: 530 864-129 E-mail address: perragirl@gmail.com | V 24 2014. | TED | | | |
| 1. State of Arizona, County of MOHAVE ss: 2. I (Name) Lawa George Pezza 3. Reside at (Address) 3145 E. FLAMINGO RD | BLM Date Stamp | PHOENIX, ARIZONA | 2014 NOV 19 A 10: 58 | RECEIVED AZ STATE OFFICE | |
| City | ect to the prov nts with the Un LICK PEZZ | isions and ited States | ntes, mo penaltie , are tru | es of 18 le and <i>HUALA</i> | OA |
| 5. That I am personally acquainted with the mining claim(s). The work and in expense of the owner(s) of said claim(s). Said contiguous group of claims, I | 6444 | | | | 5 } |

way #3 5

County, Arizona.

| Line | AMC | CLAIM/SITE NAME | COUNTY RECORDER | | \$37 <u>.</u> | |
|------|------------|--------------------|---------------------|------|---------------|----------|
| No. | NUMBER* | | DATA (If available) | TWP | RNG | SEC |
| 1 | 427887 | LMD PROSPECTORS | 2014617468 | 30 N | 1700 | 34 |
| 2 | | | | | | <u> </u> |
| 3 | AND MARKET | COLOR OF THE COLOR | | | | |
| 4 | | | | | | |
| 5 | | | | | | |
| 6 | | | | | | ****** |

Form: MCF108 Revised Jan. 2006 Page 1 of 2

| | | | | | 1 | | | | |
|--------------|--------------|----------------|---------------|--------------------|----------------------|-------------|---------------------------------------|---|---------------|
| | | | | | BLM Date Stamp | | PHOENIX, ARIZONA | 7014 NOV 19 A 10: 59 | RECEIVED |
| 7 | | | | <u> </u> | | | | | |
| 8 | - | | | - | | | | - | |
| 9 | | | | | | · | | | |
| 10 | | | | | | | | | |
| 3. That | the work and | , | performed wer | IICK Pez | | TRASH | 8CD C | ANS | |
| | . 11.7. 14 | | A Da | | · · | | | | |
| | d://·// | Signature: | axis y | | | | · · · · · · · · · · · · · · · · · · · | ···· | ····· |
| | | STRUCKS FLEIGH | iore me.a Not | | The | | wash. | | ı d |
| | . | \sim | _ | ary Public, this _ | Th | _day of _N | vembe | 70 20 | 14 |
| 3y: <u>/</u> | . | PEZZA A. K | _ | | 7th | _day of _N/ | NOTA STATE | RY PUBL OF NEV | NDA I |
| By: | AURA | PEZZA | _ | | 7th | | NOTA STATE Cour | RY PUBL OF NEVA Ity of Clark DAGLANI | ADA k D |

Form: MCF108 Revised Jan. 2006 Page 2 of 2

This form is available from the Arizona Department of Mines & Mineral Resources and may be reproduced.

Customer Name Update Screen

| System ID:MC | | | | |
|----------------------------------|-------|----------|----------------|--|
| Name: PEZZA LAURA GEORGE | | | Lookup | |
| Proprietor #: 2362534 | R | | Renumber To: | |
| Category: P - PRIVATE | / ~ | OLD | ADDRESS | |
| Address: 28100 N PIERCE FERRY RD | | | 以のことのファ | |
| | | | | |
| City: MEADVIEW | | | | |
| State: AZ | | | | |
| Zip: 864441813 | | | | |
| ☐ UNDELIVERABLE | | | | |
| Email: | | | | |
| | | | | |
| | | | | |
| | | Save/Ove | rride DataFlux | |
| Save | | Odverove | mac Batariax | |
| | Delet | e Re | number | |

United States Department of the Interior Bureau of Land Management

Receipt

LANDS/RECREATION & PLANNING ONE N CENTRAL AVE PHOENIX, AZ 85004 -2203 Phone: 602-417-9200

No:

3171932

Transaction #: 3264753

Date of Transaction: 11/19/2014

CUSTOMER:

LAURA G PEZZA

3145 E FLAMINGO RD

LAS VEGAS,NV 89121-4352 US

| LINE # | QTY | DESCRIPTION | REMARKS | UNIT PRICE | TOTAL |
|-----------|----------------|---|------------|---------------|-------|
| 1 | 1.00 | LOCATABLE MINERALS / MINING CLAIMS- NOT NEW-UNADJUD,ONE AUTH NO. ONLY / MINING CLAIM MONEY RECEIVED CASES: AMC427887/\$10.00 | POL 2014/1 | - n/a - | 10.00 |
| | TOTAL: \$10.00 | | | | |

| | PAYMENT INFORMATION | | | | | | | |
|---|---------------------|--|-------------|------------|--|--|--|--|
| 1 | AMOUNT: | 10.00 | POSTMARKED: | N/A | | | | |
| | TYPE: | CHECK | RECEIVED: | 11/19/2014 | | | | |
| | CHECK NO: | : 2066 | | | | | | |
| | | GEORGE, LAURA L 833 ALDER ST CHICO CA 95928 US | | | | | | |

| REMARKS | |
|---------|--|
| | |

This receipt was generated by the automated BLM Collections and Billing System and is a paper representation of a portion of the official electronic record contained therein.



Form 3830-2 (October 2013)

UN STATES DEPARTMENT OF THE INTERIOR BUREAU OF LAND MANAGEMENT

MAINTENANCE FEE WAIVER CERTIFICATION



FORM APPROVED OMB NO. 1004-0114

Expires: October 31, 2016
42788

SEE INSTRUCTIONS ON PAGE 2

- . This small miner waiver is filed for the assessment year beginning on September 1, 2014 and ending on September 1, 2015
- The undersigned and all related parties owned ten or fewer mining claims, mill, or tunnel sites located and maintained on Federal lands in the United States
 of America on September 1, 2014
- 3. The undersigned have performed the assessment work required by law for each mining claim listed prior to filing this waiver and understand that by filing this form, the undersigned must file an affidavit of assessment work with the Bureau of Land Management (BLM) by the December 30th following the filing of this waiver.
- 4. The undersigned understand that if the assessment work obligation has not yet come due under 30 U.S.C. 28 (for those claims in their first assessment year only), a notice of intent to hold reciting this condition must be recorded by the December 30th following the filing of this waiver.
- 5. The undersigned understand that mill and tunnel sites may also be listed on this waiver and be waived from payment of the maintenance fee, and that a notice of intent to hold for these sites is required to be filed with the BLM by the December 30th following the filing of this waiver.
- The undersigned understand and acknowledge that pursuant to 43 U.S.C. 1212 and 18 U.S.C. 1001, the filing or recording of a false, fictitious, or fraudulent document with the BLM may result in a fine of up to \$250,000, a prison term not to exceed five years, or both.
- 7. The mining claims, mill or tunnel sites for which this waiver from payment of the maintenance fees is requested are:

| CLAIM OR SITE NAME | | ECORDATION SERIA | AL NUMBER |
|--|-----------------|-------------------------|------------|
| L.M.D. Prospectors | AMC42788 | 7/ | |
| 2. | | | |
| 3. | | | |
| 1. | | ש־ | 2 |
| 5. | | 舌 | = = |
| 5. | | | |
| 7. | | \times | - 5.5 |
| 3. | | D | - 3 |
|). | | RIZ | U mm |
| 10. | | | 2 7 |
| The owner(s) (claimants) of the above mining claims and sites are: | | A | 9 CH |
| Laura George Pezza | The second | 100 | |
| (Owner's Name - Please Print) 28100 Pierce Ferry Rd. | Meadview | vrer's Signature) AZ | 86444 |
| (Owner's Mailing Address) | (City) | (State) | (Zip Code) |
| Michael A Kelley | m. M. o | 7 Wille | |
| (Owner's Name - Please Print) | (6 _V | vner's Signature) | <i>y</i> |
| 28100 Pierce Ferry Rd. | Meadview | AZ | 86444 |
| (Owner's Mailing Address) | (City) | (State) | (Zip Code) |
| Dominick Pezza | (chom mad) | le tons | 2) |
| (Owner's Name - Please Print) 3450 N. Hualapai Way #2107 | Las Vegas (Ov | vner's Signature | 89129 |
| (Owner's Mailing Address) | (City) | (State) | (Zip Code) |
| Vince Pushinaitis | Vencent D | Pushino | eito |
| (Owner's Name - Please Print) P.O. Box 774 | (Ov | vner's Signature) AZ | 86444 |
| (Owner's Mailing Address) | (City) | (State) | (Zip Code) |
| Continued on page 2) | Meadview (City) | 5 2014 | |

| | (Ournar's Nama Blassa Brint) | (Owner's Signature) | | | |
|-----|-------------------------------|---------------------|------------------|------------|--|
| | (Owner's Name - Please Print) | (Owi | ier's Signature) | | |
| | (Owner's Mailing Address) | (City) | (State) | (Zip Code) | |
| N/A | | | | | |
| | (Owner's Name - Please Print) | (Owr | ner's Signature) | | |
| | (Owner's Mailing Address) | (City) | (State) | (Zip Code) | |
| N/A | | | | | |
| | (Owner's Name - Please Print) | (Own | ner's Signature) | | |
| | (Owner's Mailing Address) | (City) | (State) | (Zip Code) | |
| N/A | | | P | - 3 | |
| | (Owner's Name - Please Print) | (Owr | ner's Signature) | D 2: | |
| | (Owner's Mailing Address) | (City) | (State) | (Zip Code) | |

INSTRUCTIONS

- 1. This certification is made under the provisions of 43 U.S.C. § 1744 and 30 U.S.C. §28-28k and the regulations thereunder (43 CFR Part 3830).
- 2. The claimant(s) must fill in the dates in paragraph 1 for the beginning and ending of the assessment year for which this waiver is sought.
- 3. The claimant(s) must fill in the date in paragraph 2 for the beginning of the assessment year for which this waiver is sought.
- 4. All claim and site names and BLM serial numbers must be listed for the mining claims, mill sites, and tunnel sites for which the waiver is sought.
- 5. All owners of the mining claims, mill sites, and tunnel sites and their addresses must be given.

false, fictitious or fraudulent statements or representations as to any matter within its jurisdiction.

- 6. This waiver form must be signed by all the claimants or their designated agent, in original form. If an agent is designated, a notarized designation of agent, signed by all of the claimants with proper address given, must be submitted with this waiver.
- 7. This form must be filed no later than September 1st for the upcoming assessment year in the BLM State Office where the mining claims or sites are recorded, or the waiver cannot be granted by the BLM. (Example: To obtain a waiver for the assessment year 2012, which begins on September 1, 2011, you must qualify for and file for a waiver no later than September 1, 2011, in the proper BLM State Office.)
- 8. For all mining claims which require assessment work, you must record an affidavit of labor on or before the December 30th immediately following the filing of this waiver. For all other mining claims or sites waived, you must record a notice of intent to hold on or before the December 30th immediately following the filing of this waiver.
- 9. Mill and tunnel sites may also be listed on this waiver and be waived from payment of the maintenance fee. A notice of intent to hold for these sites is required to be filed by the December 30th following the filing of this waiver.

| | FOR OFFICIAL USE ONLY |
|-----------------------|-----------------------|
| | |
| (Continued on page 3) | (Form 3830-2, page 2) |

NOTICE!!

These documents have been scanned!

Do not place un-scanned documents beneath this notice!

Do not remove this notice from this file!

GPO Jacket No. 560-102 Print Order 61540 Rise Business Services, LLC Job=AZ15 6/24/2019



Box Number= AZ15127



Claim Begin-End: AMC427887-AMC427887

5 Miscellaneous



NO DOCUMENTS FOUND

NO DOCUMENTS FOUND NO DOCUMENTS FOUND

NOTICE!!

These documents have been scanned!

Do not place un-scanned documents beneath this notice!

Do not remove this notice from this file!

GPO Jacket No. 560-102 Print Order 61540 Rise Business Services, LLC Job=AZ15 6/24/2019



Box Number= AZ15127



Claim Begin-End: AMC427887-AMC427887

6 Location Notices-Amendments and Supporting Documents

—UREAU OF LAND MANAGEMEN— MINING CLAIMS

Run Date/Time: 10/21/2015 04:29 PM

Case Type 384201: PLACER CLAIM

Claim Name: L.M.D. PROSPECTORS

01 10-21-1976;090STAT0090;43USC1744

(LIVE) Serial Register Page

Total Acres 80.000 Serial Number AMC427887 Lead File Number AMC427887

Page 1 of

Commodity:

Case Disposition: ACTIVE

Required Maintenance Fee:

\$620.00

| Name & Address | | | Int Rel |
|--------------------|-----------------------------|--------------------------|----------|
| PUSHINAITIS VINCE | PO BOX 774 | MEADVIEW, AZ 86444-0774 | CLAIMANT |
| PEZZA DOMINICK | 6600 COASTAL BREEZE CT | LAS VEGAS, NV 89108-4353 | CLAIMANT |
| PEZZA LAURA GEORGE | 3145 E FLAMINGO RD APT 1073 | LAS VEGAS, NV 89121-4355 | CLAIMANT |
| | • | | |

 Mer
 Twp
 Rng
 Sec
 Quadrant
 District/Field Office
 County

 14
 0300N 0170W 034
 SW
 KINGMAN FO
 MOHAVE

| Act Date | Code | Action | Action Remarks | Receipt Number |
|------------|-------|-----------------------------|-----------------------|----------------|
| 04/10/2014 | 403 | LOCATION DATE | | |
| 04/16/2014 | 395 | RECORDATION NOTICE RECD | 1 . | 3011879 |
| 08/31/2015 | 483 | SMALL MINER CERT FILED | 2016 | |
| 08/28/2015 | . 480 | EVID OF ASSMT FILED | 2015 | 3381591 |
| 07/14/2014 | 483 | SMALL MINER CERT FILED | 2015 | |
| 04/16/2014 | 484 | LOCATION YEAR / MAINTENANCE | 2014;\$140 | 3011879 |
| 11/19/2014 | 480 | EVID OF ASSMT FILED | 2014 | 3171932 |
| 08/31/2015 | 113 | ADDITIONAL INFO RECEIVED | STATEMENTS DP & LGP | |
| 08/28/2015 | 113 | ADDITIONAL INFO RECEIVED | STATEMENTS VP & MAK | |
| 07/27/2015 | 393 | DECISION/NOTICE ISSUED | ASSOC PLACER INFO REQ | • |
| 07/27/2015 | 669 | LAND STATUS CHECKED | | |
| 04/16/2014 | 501 | ACCT ADV IN LEAD FILE | AMC427887; | · |
| 04/16/2014 | 685 | ADDL MAINTENANCE FEE | 2014;\$420 | 3011879. |

Line Nr Remarks

DEPARTMENT OF THE INTERIOR **BUREAU OF LAND MANAGEMEN** MINING CLAIMS

(LIVE) Serial Register Page

Run Date/Time: 04/28/2014 11:10 AM

Total Acres 80.000

MEADVIEW, AZ 86444-1813

Serial Number AMC427887 **Lead File Number**

Page 1 of 1

AMC427887

CLAIMANT

01 10-21-1976;090STAT0090;43USC1744 Case Type 384201: PLACER CLAIM Claim Name: L.M.D. PROSPECTORS

Commodity:

Name & Address

KELLEY MICHAEL A

Case Disposition: ACTIVE

Required Maintenance Fee:

\$560.00

Int Rel

CLAIMANT MEADVIEW, AZ 86444-0774 PUSHINAITIS VINCE PO BOX 774 LAS VEGAS, NV 89129-8088 CLAIMANT PEZZA DOMINICK 3450 N HUALAPAI WAY UNIT 2107 CLAIMANT MEADVIEW, AZ 86444-1813 28100 N PIERCE FERRY RD PEZZA LAURA GEORGE

Quadrant District/Field Office County Mer Twp Rng Sec

MOHAVE 14 0300N 0170W 034 SW KINGMAN FO

28100 N PIERCE FERRY RD

| Act Date | Code | Action | Action Remarks | Receipt Number |
|------------|------|----------------------------|----------------|----------------|
| 04/10/2014 | 403 | LOCATION DATE | | |
| 4/16/2014 | 395 | RECORDATION NOTICE RECD | 1 | 3011879 |
| 4/16/2014 | 484 | LOCATION YEAR / MAINTENANC | 2014;\$140 | 3011879 |
| 4/16/2014 | 392 | MONIES RECEIVED | \$420.00;1 | 3011879 |
| /16/2014 | 501 | ACCT ADV IN LEAD FILE | AMC427887; | |
| 4/16/2014 | 685 | ADDL/CURABLE MAINT FEE | 2014;\$420 | 3011879 |

NING CLAIM STATUS REPORT

| Data Entered: 04/28/14 RAM | MTP Checked B GEO Checked B | |
|--|--|-------------------------|
| LEAD SERIAL NUMBER: AMC 43788 | 7 thru AMC | |
| NUMBER OF CLAIMS & TYPE: LODE PLACER ASSOCIATION PLACER MILL SITE TUNNEL SITE TOTAL ACREAGE: (Placer Only) NUMBER OF LOCATORS: DOCUMENTS RECEIVED VIA: Over-the-Counter | CHARGES: Location Fee @ \$34 = \$ Processing Fee @ \$20 = \$ Maintenance Fee @ \$140 = \$ Add'l Maint Fee for Assoc Placer = \$ SUBTOTAL \$ Other Fees \$ Other Fees \$ TOTAL \$ | 34 330 140 430 |
| T 30N R 17W T R T R T R T R | SEC SEC SEC SEC SEC SEC SEC SUBJ TO PL 359: Yes [| |
| SPLIT ESTATE: N/A [] SX [] PX [] OTHER [SRHA [] Was proper Notice filed if locat RECONVEYED MINERALS ON BLM LAND REQUIRE OPENING Open to Entry OnN/A | ed on SHRA Land? Yes [] No [] | M6 42 788 |
| OMMENTS/STATUS: VOID[] PARTIALLY VOID[] OTHER[] CLEO Suport with Land d | | es [] |
|] Claimant acknowledges that portions of the following claim | (s) site(s) may be void or voidable. | |
| rinted Name of Claimant | Signature of Claimant | |
| ************************************** | JDICATION************************************ | |

| LOCATION NOTICE FOR DIACET AND A | | -0 | |
|--|-------------------------|----------------|-----------|
| LOCATION NOTICE FOR PLACER MINING CLAIM | | 0 | |
| NOTICE IS HEREBY GIVEN that the | | OENIX, ARIZONA | APR AZE |
| PROSPECTORS placer mining claim has been located by | BLM Date | × ; | STA |
| AURA GEORGE PEZZA, MICHAET A. Kelley | Stamp | AR . | |
| MOSE Current mailing | | 70 | |
| Address is 28/00 PIERCH FERRY RD MEADVIEW AZ | | A L | FFICE |
| placer mining claim has been located by AURA GEORGE PEZZA, MICHAEL A. KCHEY Whose current mailing MINCE PLISH IN AITIS Address is 28100 PIERCH FETRY RD MEADVIEW AZ H - (NOMINICLE - 3450 M. HUALAPAI WAY # ZFT 2107 GAS MY 89129, 7 (VIAMOE - POBOX 774 MEADVIEW) 444 | | , | - 1 |
| The general course of this claim is PLACER | and it is situate | | |
| Mo HAVE County, Arizona. | and it is situate | a in | |
| This claim is 2,640 feet in length and 1,320 | _feet in width. This cl | aim runs fi | rom the |
| location monument on which this location notice is posted approximatel | y 1,320 feet in a | N | |
| direction to the \underline{S} end line and $\underline{2640}$ feet in a \underline{E} | direction to the | (u) | end line |
| This claim is marked by four monuments, one at each corner of the clain | n. | | |
| The location monument on which this notice is posted is situated | within Section 34 | / | |
| 30 N , Range 17 W , Gila Salt River Base and Merid | within Section | , IOW | nsnip |
| Cordings of the fall wind land to the fall winds | ıan, Arizona. This clai | m encomp | asses |
| portions of the following legal subdivision(s) if located by legal subdivision | n or the following qua | rter section | n (s), |
| section (s), Township (s) and Range (s) South West | half of the | Sout | 6 |
| Jest gerarder of 5-34-7-304 R-17W, Gila | a Salt River Base and | Meridian | Arizona |
| The locality of this claim with reference to some natural object or | normanant manus | t - t - t - | Anzona. |
| information (if any) concerning its locality are as follows: Monum | permanent monumer | and addi | itional |
| 2 XI called S are I D | 1008 - US C | oast | |
| . Thouse Den dy Bench Mous | Ker W-58 | 5 - 17 | 134 |
| | | | |
| DATED AND POSTED on the ground this day of April | , 20 14 | | |
| OCATOR (s) The head of the Things | lift of la | ller 9 | 25-92 |
| 1530 Stoff of | | Form N | 1CF102 |
| This form is available from the Arizona Department of Mines & | | Revised Ju | ıly 2005 |
| A Department of Mines & | Mineral Resources and | I may be re | produced. |
| cent J. Vusking ites Com. | nich tes | 30 | |
| Conference of the conference o | | | |

Revised July 2005

This form is available from the Arizona Department of Mines & Mineral Resources and may be reproduced.

Input Parameters for Geographic Report with Land

System Id = CR

Admin State = AZ

Geo State = AZ

Casetype Begins With

Case Disp Txt = AUTHORIZED, CANCELLED, EXPIRED, PENDING, REJECTED, RELINQUISHED, WITHDRAWN

Mer Twp Rng =

Section =

Mtrs = 14 0300N 0170W 034, 14 0300N 0170W 999

Commodity =

Commodity Txt =

Pending Org =

Pend Org Decode =

Total Rows Returned: 4

RUN TIME: 11:15 AM

Adm State: AZ

UNITED STATES DEPARTMENT OF INTERIOR
BUREAU OF LAND MANAGEMENT
GEOGRAPHIC REPORT WITH LAND
Sorted by Serial Number

RUN DATE:

04/28/2014

Page 1 of 1

Serial Number:

AZA 017637

Total Case Acres:

48.790

Casetype Case Disp 14 0300N 0170W Sect Sur Typ Sur Num Suff Subdivision

Act Pend

281001 A

AUTHORIZED

034 ALIQ

E2;

Serial Number:

AZA 017637B

Total Case Acres:

48.790

Casetype Case Disp

14

0300N 0170W

Sect S

Sur Typ Sur Num Suff

Subdivision

Act Pend

282201

AUTHORIZED

Case Disp

034 ALIQ

E2;

Serial Number:

AZA 022277

Total Case Acres:

17.910

14 0300N 0170W

Sect

034

Sur Typ Sur Num Suff

<u>Subdivision</u>

Act Pend

Casetype 286203

AUTHORIZED

1300IN 0170V

MNR MNR NENWNE, W2NENE, W2SENE;

NWNESE, E2E2SE;

PARTIALLY SURVEYED TOWNSHIP 30 NORTH RANGE 17 WEST OF THE GILA AND SALT RIVER MERIDIAN, ARIZONA

STATUS OF PUBLIC DOMAIN LAND AND MINERAL TITLES

| | MOHAVE | COUNTY | | | STATUS OF PUBLIC DOMAIN LAND AND MINERALTITLES |
|--|---|--|--|--|--|
| | 4 | 3 | 2 | 4 39.83 3 39.88 2 39.93 1; 39.98 | BRBEX TO SERRIEBATED TRACTS TRESUMERY ORIGINAL SURVEY TRACT FOR T 0 MDC SUSDIVISION |
| 8 | | | 5 02-70-0066 D/C AP 025930 GD Recon 935959 | 12 02-70-0066 D/C | FOR DRIBERS EFFECTING DISPOSAL OR USE OF UNIDENTIFIED LANDS VITHINDAMN FOR CLASSIFICATION, MINERALS, WATER AND/OR OTHER PUBLIC PURPOSES, REFER TO INDEX OF MISCELLANEOUS DOCUMENTS: All lands within 6 miles of Colo. River V of 114th Minerulation in Tenja Vidi. Colo. River Sur. 30 1/31/1903 All lands within 1/4 mile of Colo. River included in |
| 17 | 16 | 15 235959 AR 035930 BCD Recon BCD Recon | 02-70-0066 Dr.C | 1 3 925959 | Vall. Pwr. Site Res. 446 ED 9/5/1914 All lands which when sur. will be within legal subdivisions within 1/4 nile of Cola. River included in VP Dec. 7 (484-9) 52/5/1917 All land within Boulder Canyon or Black Conyon Reservoir sites at less than 1250 Feet altitude to include when sur. every shallest legal subdivision included in Vall. Pwr. Site Cl. 210 (484-3) 0 Inter 17/21/1962 |
| 20 | 21 | 22 | 23 A 22017 | 24 | DIST. NO. 2 GRAZIMO DIST. NO. 2 PROTRACTION DIAGRAM NO. 6 MDS 437 SV PLO 5040 REV VDL SO 1/31/1903 - SEE HI |
| 29 PHX 080800 VD Recon Loke Mead Nati Rec Area | 28 MS 3405 41123 4123 805048 Brc | 27 935959 | A 6447 A 18536 26 A 28077 R.W. AZA 29113 R.W. 10' | 25 935959 | |
| 1 3670 F | 33 | A 176375 RNV 50: | 35 | 36 | CURRENT TO BY 6/3/1999 BT |
| | 29 Prix pagenge VD Recon | 8 9 17 16 20 21 29 28 ARABISS 2-20 ARABISS 3-20 ARAB | 8 9 10 2 36 96 1 33 00 17 16 15 15 20 21 22 21 22 21 22 21 22 21 22 21 22 21 22 21 22 21 22 22 | 8 9 10 2 3.6 sq. 1 32.00 62 79 5966 1 32.00 62 79 5 | 17 16 15 14 13 20 21 22 23 A 2007 September 22 24 A 2007 September 22 25 A 2007 September |

30 chains to the inch

T. 30N R. 17.W